

# POWER RESORT. NIKKO

## Nikkō Sightseeing Guide



Recharge At Nikkō!!

# POWER RESORT. NIKKŌ

Natural Magnificence, History, Heritage, Cuisine,  
Activities, People...

Exciting, Revitalizing Nikkō Awaits Your Visit.

Nikkō: A Trip You'll Remember.



## World Heritage Resort Area

### Nikkō

#### Feel the Shogun Spirit.

UNESCO has recognized Nikkō's shrines and temples as a World Heritage center. The most notable of these are Nikkō's Tōshōgū Shrine, Nikkōzan Rinnōji temple, and Futarasan shrine. Visitors can sense the profound historical importance of these sites. Here you can experience the spirit of the unique and long-lasting political system known as the Edo Shogunate, and you can sense the presence of Tokugawa Ieyasu, who established this system and became its first shogun.



## Nature Resort Area

### Okunikkō

#### Home of lake, waterfall, and wetland deities

Summer resort area, popular from old times to the present. At an elevation 1,000 m (3,280 ft), the area remains cool during the summer months. The area is filled with captivating nature, which you can see at Lake Chūzenji and the Kegon Falls as well as wetland areas including Lake Yunoko, Yukawa River, Senjōgahara, Odashirogahara and other locations. The entire wetland area has been registered as a protected site under Ramsar Convention.



## Rivers, Hot Springs, and Theme Parks

### Kinugawa and Kawaji

#### Home to divinities of water and clear streams

The Kinugawa Onsen, along the Kinugawa River canyon, are also nearby a number of exciting theme parks, including Tōbu World Square and Edo Wonderland (Nikkō Edo Mura). Visitors to Kawaji Onsen can also enjoy the natural splendor of the Ryūkyō Gorge, and the comfort of natural hot springs.



## Mountain Resort Area

### Yunishikawa, Kawamata, Okukinu

#### Land of mountain spirits

These mountain villages are steeped in folklore reaching back 800 years, to before the Edo period, when the Taira clan settled here after they were defeated in battle by the Minamoto clan. The area is blessed with crystal-clear streams and great natural beauty. Go slowly and you will encounter numerous hot springs, including the Yunishikawa Onsen, the Kawamata Onsen, and the Okukinu Onsen.



## Suginamiki Road Resort Area

### Imaichi

#### Giant old trees & the spirit of renewal

During Edo times Imaichi flourished as a post station situated on Nikkō Highway, at the point where the road forked into the Nikkō Reiheishi and Aizunishi Highways. Today's streets retain traces of their ancient appearance. Guinness World Records recognizes the beautiful Suginamiki Road as the world's longest tree-lined roadway.



## Ravine Resort Area

### Ashio

#### Where mountain gods shake the earth.

Ashio is situated southwest of Nikkō City, surrounded by mountains and valleys. From 1610, when copper was discovered here, until 1973, when the mountain was closed, Ashio flourished as the country's top mining town. During the Edo Period, the mine supplied copper for coinage and for use in the construction of Nikkō's Tōshōgū shrine and the roof tiles of Edo Castle. With the coming of the Meiji Era, mining techniques were modernized and the copper output went up.





World Heritage Resort Area

Nikkō

Feel the Shogun Spirit.



World Cultural Treasure Nikkō  
Shrines are host to many  
seasonal celebrations

History

World Cultural Treasure



Nikkō Tōshōgū Shrine Yōmeimon Gate

One of numerous shrines that enshrine Tokugawa Ieyasu, first Shogun of the Edo Shogunate. The structure is representative of Tōshōgū style, with a dazzling multicolored gate decorated with 508 sculptures. The gate reflects Shogun's wish for Japanese peace. (Now undergoing renovation work projected to continue through March 2019.)



Shinkyo Bridge Futarasan Shrine

The Futarasan Shrine is dedicated to the three sacred mountains of the area: Futara (also called Nantai), Nyohō, and Tarō. The stunning vermilion-lacquered Shinkyo Bridge (Sacred Bridge) is part of the shrine, and retains its long association with mysterious legends.



Sanbutsudo Hall, at the Nikkōzan Rinnōji

This is the main building of the Rinnōji temple complex. Built during the Heian Period, this is the largest wood building in eastern Japan. (Now undergoing renovation work projected to continue through March 2019.)



Nikkōzan Rinnōji Temple Taiyūin

Mausoleum of Tokugawa Iemitsu, the third Shogun of the Tokugawa Shogunate. There are many fascinating things to see here, including the magnificent Nitenmon Gate, and then Kōkamon Gate, so reminiscent of Ryūgū Castle.

Illumination

The nighttime illumination on the Nikkō shrines and temples—showing off these World Culture Treasures even in the dark—creates a mysterious ambiance. Try walking the approach to one of these shrines in the quiet of the evening, and you will feel a great difference from daytime visits. (Through early November)



Events

Parade of 1000 Samurai Warriors

The two-day event at Nikkō Tōshōgū Shrine is held twice a year, once in the spring and again in the fall. A procession of over 1,200, dressed in 53 variations of armor and costume, carries portable shrines (mikoshi) to their destination at Otabisho. (Spring dates: May 17 and 18 Autumn dates: Oct 16 and 17)



Yayoi Festival

An annual event centered at Futarasan Shrine that has been going on for over 1200 years, this profoundly traditional festival proclaims the coming of Spring. The main event is a procession of 13 flower-adorned floats, eight from the east community and five from the west. (April 16 and 17)



Gōhan Shiki

Nikkōsan, where Buddhism and Shinto live side-by-side, is a famous sacred training place for the mountain worship for the mountain priests. The Gōhan Shiki (Rice Meal Ceremony) is part of a unique Nikkō's ancient mountain Buddhism. Its origin dates back to the Nara Period, when the priest Shōdō built a temple in Mt. Nikkō. (April 2)



Local Dishes

Let's Eat!



Nikkō Yuba

Soy milk is extracted from soybeans and boiled, producing a thin skin at the top of the liquid. The skin is lifted off, and dried...and that's yuba. There are numerous ways to eat it: for example, by including it in sashimi, sushi rolls, or soba.



Quick Travel Information

Nikkō City is located in the northwest part of Tochigi Prefecture. With an expanse of 1,449.87 square kilometers, it accounts for some 1/4 of the prefecture's area. Its range extends over the Nikkō volcanic group, the upstream area of the Kinugawa River, and the basin of the Daiyagawa River. Many of the mountain areas surrounding Nikkō National Park are designated "developing mountain villages" with responsibility for cultivating watersheds and preserving the natural environment; some of the area is also designated for special upstream development. The region has varied topography; urban areas are on flatland with an altitude of about 200 meters (656 ft), while other areas are mountainous, with peaks reaching above 2,000 meters (6,562 ft). The area has an inland climate, with four distinct seasons favoring different types of recreation and different tourist attractions—a variety that draws many Japanese and foreign tourists year-round. Average yearly temperature is about 12°C in city areas, and about 7°C in the mountains. Summers are relatively cool; while winter temperatures often drop below freezing. The large temperature variations support a truly beautiful natural environment that changes with the seasons.



Look



Nature Resort Area

Okunikkō

Home of lake, waterfall, and wetland deities




Large lakes, wetlands, beautiful waterfalls, fishing, winter skiing...!

Nature



Yutaki Waterfall

Situated at the southern end of Lake Yunoko, this waterfall is 70 m (230 ft) high and 25 m (82 ft) wide. Visitors can walk down to the base and enjoy some great views from the nearby observation deck.



Kegon Falls

The most famous of the many falls in the area; rated one of the three best in the country. The river drops 97 meters (318 ft) straight down from a cliff, churning up a ceaseless roar at the base. This is a great spot for nature viewing.



Lake Chūzenji

This beautiful lake, located close to Kegon Falls in Okunikkō, has a 25-km (15½ mile) perimeter and a maximum depth of about 163 meters (135 ft). The lake is also known as Sachi-no-umi ("sea of fortune").



Lake Yunoko

Formed from the eruptions of Mitsudake volcanoes, the lake has a 3 km (1/9 mile) perimeter. You can walk all the way around in about one hour.

Okunikkō Yumoto-Onsen Snow Festival

Beginning in December and running into March, the festival includes many activities that highlight the mysterious properties of snow and light. There are many events to keep you busy, including: "1,000 snow lanterns," ice sculpture exhibitions, photo contests, and star gazing tours.



Wetlands Recognized Under the Ramsar Convention



Senjōgahara Marshland

Located near the center of Okunikkō, with a wood trail to facilitate access. A great place to hike while viewing the alpine plants, the wild birds, and many other lovely sights.



Odashirogahara Marshland

A small marshland with a perimeter of 2 km (1¼ mile), located west of the Yukawa River, and surrounded by the Mizunara forest. Only about ¼ size of the nearby Senjōgahara marshland.

Activities



Nikkō Yumoto Ski Resort

A fine place to ski, usually covered with very skiable powdery snow. The onsen are an added attraction. An enjoyable resort area for the whole family, from beginners on up.

Snowshoeing

Okunikkō gets closed in by deep snows during the winter months, with some of the area turning into inviting snowfields. A quiet nature-filled place, ideal for snowshoe trekking.



Trout Fishing in Lake Yunoko and the Yukawa River

In 1902, Scottish merchant and long-term Japan resident Thomas Glover introduced the practice of stocking the lake and river with brook trout. To this day, therefore, the area remains something of a holy ground for fly fishing.



Hiking

You can find many great nature-filled hiking routes throughout the area. Good hiking areas include (but are certainly not limited to) Lake Yunoko, Senjōgahara, and the Ryūzu Falls.

Local Dishes

Let's Eat!



Inland sockeye salmon

If you're going to eat in Okunikkō, why not try the Inland sockeye salmon, the "king" of freshwater fish—straight from Lake Chūzenji.

Quick Travel Information

Michelin Travel Guide Japan rates Nikkō!

The French-based Michelin Green Guide has awarded multi-star ratings to several Nikkō sites.

- ★★★★★ Tōshōgū Shrine
- ★★★★★ Rinnōji (Temple), Iemitsu Mausoleum, Kanmangafuchi (Gorge)
- ★★★★★ Futarasan Shrine, Lake Chūzenji, Nikkō Tamozawa Imperial Villa

Look



Rivers, Hot Springs, and Theme Parks

Kinugawa and Kawaji



Home to divinities of water and clear streams



Enjoy theme parks, river areas, and hot springs.

Nature



Ryūōkyō Gorge

Ryūōkyō Gorge runs about 3 km (1.9 miles) between two intermountain hot springs: Kawaji Onsen and Kinugawa Onsen. This beautiful scene was formed about 22 million years ago as the flow of the Kinugawa River wore away volcanic rock that had been thrown up by undersea eruptions.

Tateiwa Suspension Bridge

Completed in July 2009, this beautiful footbridge passes 40 m (131 ft) above the Kinugawa River. Walkers on the bridge enjoy a wonderful view of the river's rapids and the surrounding green mountains.



Hot Springs



Kinugawa Onsen

Sometimes referred to as "Tokyo's living room," this onsen area draws more than 2 million tourists each year. This was once part of Nikkō's temple area, receiving day trips from Japanese lords (daimyo) and priests.



Kawaji Onsen

Famous onsen situated near the merging of the Kinugawa and Ojikagawa Rivers, whose waters are said to heal wounds and burns, respectively. The town area hosts the Onade rock—a sexually suggestive stone said to promote fertility and easy childbirth.



Moonlight Flower Garden

A welcoming event held on autumn evenings, with the onsen area adorned with lights and flowers. (September)

Activities

Theme Parks



EDO WONDERLAND (Nikkō Edo Mura)

Distinctive recreation of life in an Edo town. After entering through a checkpoint gate, you can walk through town streets, an inn area, a business area, samurai residences, and more. Along the way you will meet Edo townspeople, feudal lords, princesses, and ninja.



Tōbu World Square

A miniature park with more than one hundred 1:25 scale models of the world's well-known buildings and historic relics. Populated with about 140,000 "miniature people."

Activities



Kinugawa River Boat Rides

The boatman skillfully steers the riverboat through the gorge, as you look out at bizarre rock formations. Or try rafting down the river for even more thrills.



Kinugawa River Canoeing

Safe and enjoyable for everyone, from little to kids to senior citizens.



Kinugawa River Rafting

You row together with your guide through beautiful natural surroundings!

Local Dishes

Let's Eat!



All-you-can-eat strawberries

Winter tochiotome strawberries are available from late December. These very high-class strawberries from Tochigi Prefecture are widely celebrated.

Quick Travel Information

Seasonal temperatures throughout Nikkō

	Jan. to Mar.	Apr. to June	July to Sept.	Oct. to Dec.
Nikkō	0.3-4.5	8.0-19.7	23.8-25.5	3.9-13.5
Okunikkō	-3.6- -0.1	3.2-14.7	16.1-20.3	-0.3-10.0
Kinugawa and Kawaji	-1.7-2.8	6.7-18.3	21.5-23.7	2.5-12.9
Yunishikawa, Kawamata, Okukinu	-3.5-0.7	4.5-16.5	17.4-22.0	0.1-11.3
Imaichi	1.4-4.5	8.4-20.2	21.0-25.5	4.6-15.0
Ashio	0.1-3.8	7.1-18.7	17.3-24.0	2.4-12.2

[ Unit : °C ]

Look



# Mountain Resort Area Yunishikawa, Kawamata, Okukinu

Land of mountain spirits



## Deep in the mountains!

### Hot Springs



#### Kawamata Onsen

Situated upstream of the Lake Kawamata, the onsen is set amidst mountains, with its waters flowing through vertical rock faces and around large rocks. Enjoy a secluded soak while looking out at the stunning natural scene around you.

### Activities



#### Amphibious Bus (Yunishikawa)

Take this unusual bus for a ride on the river, and visit the (otherwise inaccessible) machinery and facilities inside the dam.

### History



#### Heike Village

This exhibit illustrates the lifestyle of the Taira clan after their defeat by the Minamotos. It includes statuary of priest Kiyomori and the famous clan member Atsumori, images of youth going out to battle Ichinotani, and more.

#### Kamakura Festival at the Yunishikawa Onsen

Hundreds of snow houses (kamakura) are built and illuminated during this distinctive winter festival, which runs for almost three months, from January to March. Other events include sleigh riding and barbecues.



### Nature



#### Kinu-numa

A high moor (marsh), at an altitude of about 2,040 meters (6,692 ft), with its own very distinctive vegetation.



#### Setoaikyo Ravine

A beautiful ravine about 2-km (1¼) wide. One of Tochigi's "100 best scenes." Enjoy terrific views from the observation deck or the delightful suspension bridge.



#### Geysers

A major attraction at the Kawamata Onsen, the geyser erupts from the floor of the valley once every 40 to 50 minutes. View the scene from the observation deck or from a bridge above the eruption.



#### Yasuragi-no-Mori Nature Park

Located in a deep green virgin forest, the park includes a campground and a "four-seasons" nature center. A great place to rest and reestablish your bond with Nature.



### Local Dishes

## Let's Eat!



#### Taira-family Food

Enjoy local river fish, local game (deer, bear, and Asian salamander), carefully cooked over a sunken hearth.

## Quick Travel Information

### Foreign Exchange Rates (2019/2/15)

Country & Currency	Code	Sell rate → Yen		Buy rate → Yen	
		CASH	T/C	CASH	
US Dollar (USD US\$)	USD	113.24		109.20	107.44
Euro Members, Euro (EUR €)	EUR	128.68		123.01	120.68
British Pound Sterling (GBP £)	GBP	153.30		137.04	129.30
Korean Won (KRW)	KRW	11.32			8.32
Hong Kong dollar (HKD HK\$)	HKD	16.50			11.64
Singapore Dollar (SGD)	SGD	87.17			75.51
China Yuan (CNY ¥)	CNY				
Taiwan New Dollar (TWD)	TWD				

Look



Suginamiki Road Resort Area

Imaichi



Giant old trees & the spirit of renewal

Walk along the world’s longest tree-lined road, for a trip through old Japan.

Nature



▲ Suginamiki Road (cedar-lined avenue)

Giant Japanese cedars line both sides of the road over its entire 37 km (23 mile) length. Recognized by Guinness World Records as the longest tree-lined road in the world, Suginamiki Road is considered a special historical landmark and a special natural monument.



▲ Roppōzawa

A favorite location on the Kirifuri Plateau, the site offers grand views of Kuriyama Dam, Mt. Tsukuba, and much more besides. To get here, you go over the beautiful 290 m (951 ft) Roppōzawa Bridge.



▲ Ōsasa Farm

Located inside Nikkō National Park at an altitude of 1,030–1,320 meters (3,379–4,330 ft), the farm offers a great view of the Kantō Plain. Animals and people living here enjoy quiet, tranquil surroundings amidst great natural beauty.

Nikkō Soba Festival

Soba cooks from all over Japan set up stalls here to offer their own special soba preparations.



Let's Eat!

Local Dishes



Soba

Imaichi offers great-tasting water and delicious soba. The taste of Imaichi hand-made soba is unique to this area.

Quick Travel Information

Please keep in mind that fees are subject to change.

Look

■ Itinerary Example ①

Haneda Airport [Narita Airport]

Asakusa (visit downtown and see Tokyo Sky Tree)

Visit Nikkō (stay over)

Sano (Premium Outlets)

Haneda Airport [Narita Airport]

Haneda Airport [or Narita Airport] to Asakusa by limousine bus

●Travel time: About 39 min [1 to 2 hours]  
●Fare: 717 yen [2,800 yen adult; 1,400 yen child]

Asakusa to Tōbu Nikkō

●Travel time: About 1 hour 50 min  
●Fare: 2,388 to 2,698 yen adult; 1,200 to 1,350 yen child

Tōbu Nikkō – Tochigi – Sano – Sano Premium Outlets

●Travel time: About 80 min ●Fare: 1,182 yen

Sano Shintoshin Bus Terminal (Kantō-Jidōsha Kōsoku Bus) – Haneda Airport [or Narita Airport]

●Travel time: About 2 hours [About 2 hours 10 min]  
●Fare: 2,550 yen adult; 1,280 yen child [4,300 yen adult; 2,150 yen child]

Ravine Resort Area

Ashio



Where mountain gods shake the earth.

Learn about the long history of the Ashio Copper Mine, and experience the splendor of the valley.

Nature



▲ Matsuki Valley


Sometimes referred to as “the Grand Canyon of Japan.” The barren cliffs towering over the ravine give the feeling that you are lost in a wasted parallel universe.

▶ Ashio Copper Smelter

Founded in 1884. Adopting technology from Finland, the Ashio Copper Smelter first established the method to stop sulfate gas emission in Japan, and then developed the clean copper refining technology.



History



▲ Ashio Copper Mine

Ashio was once the “mining capital of Japan.” Today, the restored site is the country’s largest mine exhibit.



▲ Furukawa Kakemizu Club

Western-style reception hall built in 1899 by the Furukawa Company, manager of the Ashio mine, for the purpose of receiving high-level government officials, socially important individuals, and other influential personages.



Watarase Keikoku Railway

Local trains run from Ōmama to Ashio, and back. A trolley, suggestive of an earlier era, also runs through the center of the lovely ravine from April to November.

Quick Travel Information

Please keep in mind that fees are subject to change.

Look

■ Itinerary Example ②

Haneda Airport [Narita Airport]

Ginza (Go brand shopping)

Visit Nikkō (stay over)

Sano (Premium Outlets)

Haneda Airport [Narita Airport]

Haneda Airport [or Narita Airport] to Ginza by limousine bus

●Travel time: About 35 min to 1 hour [About 1 hour 15 min to 2 hours 10 min]  
●Fare: 930 yen adult; 470 yen child [3,100 yen adult; 1,550 yen child]

Ginza to Tōbu Nikkō

●Travel time: About 2 hours 7 min ●Fare: 2,893 yen adult

Tōbu Nikkō – Tochigi – Sano – Sano Premium Outlets

●Travel time: About 80 min ●Fare: 1,182 yen

Sano Shintoshin Bus Terminal (Kantō-Jidōsha Kōsoku Bus) – Haneda Airport [or Narita Airport]

●Travel time: About 2 hours [About 2 hours 10 min]  
●Fare: 2,550 yen adult; 1,280 yen child [4,300 yen adult; 2,150 yen child]



# Nikkō attractions recommended by Foreigners living in Nikkō

Nikkō offers beautiful natural scenery and wonderful World Heritage sites, and many interesting and appealing places to see and visit. We asked foreigners living in Nikkō to tell us about their favorite sightseeing spots.




### Hiking around Senjōgahara, Ryūōkyo Gorge, and Nikkō Tōshōgū

Nice spots in Nikkō include Senjōgahara, the Ryūōkyo Gorge, and many of the waterfalls. And of course Nikkō Tōshōgū is quite famous, and then there are also many beautiful nature scenes and great hiking routes. If you're here for just a day you can probably jump around and glimpse many of the major sites. But I'd recommend at least two or three days, to give yourself enough time to visit and experience some really nice places.








Contributor:  
Wynette Terpstra (USA)



### If you're coming to Nikkō, you should certain try out the onsen.

Nikkō is blessed with natural beauty, great water and air, and its great hot springs. Kinugawa Onsen, for example, offers more than excellent bath water; you also get the great views of mountain streams, and plenty of entertainment facilities. Kawaji Onsen has kept its status as a favored health spot since times of old. And then there's the Yunishikawa Onsen, which continues to engender strong feelings as the place where the Taira family took refuge. If you're planning a future visit, keep in mind that you'll enjoy your stay even more if you study up a little on the area, and learn some Japanese, before you come.





Contributor:  
Nuan Xia Wang (China)



### Nikkō National Park, and all of the natural beauty found all around Nikkō!

I've been here in Nikkō for fifteen years, and it really is a treasure-house of natural beauty. Nikkō National Park is such a vast nature area, with Mt. Nantai and so many other beautiful mountains, and the plateaus that extend to the base of the mountains, and the wonderful lakes—like Lake Chūzenji—and the ravines. Everyone should come to see it.





Contributor:  
Zi Ling Nagashima (Taiwan)



### The Changing Seasons at Lake Chūzenji

My favorite place here is Lake Chūzenji. It extends almost to the summits of the surrounding mountains. And since Japan has four distinct seasons, the appearance of the mountains and trees changes greatly, and very beautifully, as the year progresses. In addition to the natural scenery, I also like the availability of theme parks—including Edo Wonderland (Nikkō Edo Mura) and the Tōbu World Square in Kinugawa area. They're great places to go with your family.





Contributor:  
Hong Ja Kim (South Korea)

# Nikkō's Flowers, Birds, and Fish Nature in Nikkō

Nikkō is set amidst stunning natural scenery. Its changing seasons, together with its varied topologies and environments, support many different types of vegetation, birds, and fish. If you come for a visit, take time to go out and commune with the multitude of life forms and natural wonders all around you.

## Nikkō Flower Guide

Visitors here in spring or early summer can observe many different plants in full bloom, including: Rhododendrons, mountain cherries, yamatsutsuji (azalea-like mountain plant), dogtooth violets, Rhododendron wadanum Makino, and Nikkō kisuage. At the same time, many flowers are also blooming on the Kirifuri Plateau.

- Rhododendron quinquifolium: Bright pink flower that announces the coming of spring. These flowers appear over a large area, with those in mountainous districts faring best.
- Nikkō kisuage: A one-day flower that blooms in the morning and withers away at night. Found on the Kirifuri Plateau, in clusters that look like beautiful golden carpets.



Japanese Cherry



Nikkō kisuage



Maple



Rhododendron quinquifolium

## Nikkō Bird-Watching Guide

Nikkō is noted for its distinctive wild birds. Summer birds arrive just as winter birds, such as the Bohemian waxwing and the Japanese waxwing, return north. Birds that inhabit the Kisugedaira Plateau include the common stonechat, the olive-backed pipit, and the Japanese white-eye. High-flying birds include the swift and the Asian house martin. The woods are home to a multitude of birds, the most numerous of which include the titmouse, the woodpecker, the Japanese bush warbler, the common cuckoo, and the blue-and-white flycatcher. Visit the mountain streams and you will see kingfishers and winter wrens. At Senjōgahara you may see the black-faced bunting, the narcissus flycatcher, and Latham's snipe. Many kingfishers make their home along the streams; they are known as the "treasure of the mountain stream" in appreciation of their bright-colored beauty.



Japanese bush warbler



Blue-and-white fly catcher



Kingfisher

## Come See Our Neighborhood Fish

Nikkō's beautifully clear streams are favored by char, inland salmon, and sculpin. Our lakes—including Lakes Chūzenji, Kawamata, and Yunoko—are home to many different varieties: inland sockeye salmon, rainbow trout, trout, pond smelts, and many more.

- Inland sockeye salmon: A bright silvery-white fish. Lakes Chūzenji and Kawamata, among others, are stocked with this variety.
- Char: The fish most associated with the Nikkō's clear waters and beautiful natural surroundings. Char live only within clear streams.



Char



Inland sockeye salmon

### Where to go to learn more about nature in Nikkō...

#### Nikkō Natural Science Museum

2480-1 Chūgūshi Nikkō-shi, Tochigi TEL.0288-55-0880

#### Nikkō Yumoto Visitors Center

Yumoto, Nikkō-shi, Tochigi TEL.0288-62-2321

#### Nikkō Laboratories. Fisheries Research Agency

2482-3 Chūgūshi Nikkō-shi, Tochigi TEL.0288-55-0055



If you need guidance while traveling in Japan...

# Nikkō Tourism Help Guide

Feel free to contact us if you have travel-related problems or questions. We are ready with information about sightseeing routes, hot springs, eateries, and out-of-the-way places. We are here to serve.

**Q We've just arrived in Japan.  
How can we buy railway  
tickets for a long-distance ride?**



**A** You may need to board a special express if you intend to travel a long distance by rail. You can purchase express tickets at the ticket office in most train stations. (JR ticket offices have a recognizable green motif, and are called midori no madoguchi—"green windows.") If you are traveling from Asakusa to Nikkō, you can purchase express tickets from ticket machines at Tōbu Asakusa Station, from Tōbu Travel Co., or from a travel agent.

**Q What should I do if I get sick in Japan?**

**A** If you are here on a tour, speak with your tour guide or contact the tour company in accordance with their contact policy. If you are someone tasked with helping a foreigner—for example, if you are a health-care professional, an employer of foreigners, or a staff member at local government support agency—feel free to call the Association of Medical Doctors for advice. Also don't hesitate to call if you're traveling on your own through Japan.

#### **AMDIA International Medical Information Center**

[http://amdia-imic.com/modules/activity/index.php?content\\_id=13](http://amdia-imic.com/modules/activity/index.php?content_id=13)

#### **Tokyo Center TEL.03-5285-8088**

Day	Hours	Available Languages
Every day	9:00-17:00	English, Thai, Chinese, Korean, Spanish
Mon, Wed, Fri	9:00-17:00	Portuguese
Wednesday	13:00-17:00	Filipino
Thursday	13:00-17:00	Vietnamese

**Q Is there someplace I can get English guidance  
when I come to Nikkō?**

**A** You can get English information inside Tōbu Nikkō station, and also at the Visit Japan in the Nikkō Kyōdo Center. Volunteer English translators are always on hand to assist foreign guests. Please feel free to visit the following Tourism Associations to be available in foreign language pamphlets.

Free "Strolling NIKKO" sightseeing and navigation app runs on smartphones and tablets. Use QR code to obtain free download!



android



ios

## Contact

### **Nikkō Tourism Association**

717-1 Imaichi, Nikkō City, Tochigi 321-1261

**TEL: 0288-22-1525 FAX: 0288-25-3347**

**<http://www.nikko-kankou.org/>**



Exciting, Energetic Nikkō Japan's Loveliest Resort Area

POWER RESORT. NIKKO MAP



Natural Magnificence, History, Heritage, Cuisine, Activities, People...  
Exciting, Revitalizing Nikkō Awaits Your Visit.  
Nikkō: A Trip You'll Remember. Nikkō Resort Areas.  
Renew Your Life.

**Mountain Resort Area**

**Yunishikawa, Kawamata, Okukinu** | Land of mountain spirits

**Suggested Hiking Tour**  
Time needed: 6 hours

- 1 Heike-no-Sato / Heike Village  
Charge: 510 yen  
By car: about 60 min.
- 2 Seto-ai-kyō Waterfall Suspension Bridge  
Charge: Free  
By car: about 20 min.
- 3 Geysers  
Charge: Free  
By car: about 10 min.
- 4 Meotobuchi Onsen City Parking  
Charge: FREE  
On walk: about 70 min.
- 5 Okukinu Onsen Trek

**Rivers, Hot Springs, and Theme Park Area**

**Kinugawa & Kawaji** | Home to the divinity of clear streams

**Suggested Route**  
(Time needed: about 4 hours)

- 1 Kawaji Onsen  
Charge: 500 yen  
By train: 4 min.
- 2 Ryūkyō Gorge  
Charge: Free  
By train: 15 min.
- 3 Kinugawa Onsen  
Charge: 500 yen  
On foot: 4 min.
- 4 Theme Park Tour  
On foot: 13 min.
- 5 Tatewa Suspension Bridge  
Charge: Free

**Nature Resort Area**

**Okunikko** | Home of lake, waterfall, and wetland deities

**Suggested Route**  
(Time needed: 5 hours)

- 1 Kegan Falls  
Cost: 550 yen  
On foot: about 10 min.
- 2 Lake Chūzenji  
On foot: about 5 min.
- 3 Futarasan Shrine Chūgūshi  
Cost: 300 yen  
By car: about 15 min.
- 4 Senjōgahara  
Charge: Free  
By car: 10 min.
- 5 Lake Yunoko and Yutaki Waterfall  
Charge: Free  
By foot: 5 min.
- 6 Nikkō Yumoto Visitors Center  
Charge: Free

**World Heritage Resort Area**

**Nikkō** | Feel the Shōgun Spirit.

**Suggested Route**  
(Time needed: About 4 hours)

- 1 Futarasan Shrine  
Entrance fee: Adult 200 yen, Child 100 yen  
On foot: about 14 min.
- 2 Nikkōzan Rinnōji Taiyūin  
Entrance fee: Adult 550 yen, Child 250 yen  
On foot: about 20 min.
- 3 Nikkō Tōshōgū Shrine  
Entrance fee: Adult 1,300 yen, Child 450 yen  
On foot: about 6 min.
- 4 Nikkōzan Rinnōji & Kannonodo Hall (Kyōshachō Hall, Hotoke-iva)  
Entrance fee: Adult 900 yen, Child 400 yen

**Suginamiki Road Resort Area**

**Imaichi** | Giant old trees & the spirit of renewal

**Suggested Route**  
(Time needed: About 4½ hours)

- 1 Suginamiki Park  
Charge: Free  
On foot: about 32 min.
- 2 Nikkō Suginamiki Road  
Charge: Free  
By car: about 27 min.
- 3 Roppōzawa & Kirifuri Plateau  
Charge: Free  
By car: About 12 min.
- 4 Ōsasa Farm & Kirifuri Plateau  
Charge: Free

**Ravine Resort Area**

**Ashio** | Where mountain gods shake the earth.

**Suggested Route**  
(Time needed: about 3 hours)

- 1 Watarase Keikoku Railway  
Please pay for tickets.  
Train travel time: about 7 min.
- 2 Ashio Copper Mine  
Charge: Adult 820 yen, child 410 yen  
By car: about 19 min.
- 3 Matsuki Ravine  
Charge: Free  
On foot: 5 min.
- 4 Akagane Shinsui Park/ Nitamotō Valley Trek  
Charge: Free

\*Getting to Nikkō from Airports and Major Urban Hubs: Routes, Travel Times, and Fees.

**Train**

**Example 1 Haneda Airport ▶ Nikkō City**  
● Travel Time: about 3 hours ● Fare: Adult 3,353 yen ● Travel Time: about 3 hours ● Fare: Adult 3,535 yen

**Example 2 Narita Airport ▶ Nikkō City**  
● Travel Time: about 3 hours ● Fare: Adult 5,317 yen ● Travel Time: about 3 hours ● Fare: Adult 5,619 yen

**Example 3 Tokyo ▶ Nikkō City**  
● Travel Time: about 2 hours ● Fare: Adult 5,060 yen

**Example 4 Asakusa ▶ Nikkō City**  
● Travel Time: about 2 hours ● Fare: Adult 2,698 yen ● Travel Time: about 2½ hours ● Fare: Adult 3,190 yen

**Bus**

**Example 5 Shinjuku ▶ Nikkō City**  
● Travel Time: about 2 hours ● Fare: Adult 4,000 yen ● Travel Time: about 2½ hours ● Fare: Adult 4,450 yen

**Example 6 Ginza ▶ Nikkō City**  
● Travel Time: about 2 hours ● Fare: Adult 2,893 yen ● Travel Time: about 3 hours ● Fare: Adult 3,195 yen

**Example 7 Akihabara ▶ Nikkō City**  
● Travel Time: About 2 hours ● Fare: Adult 2,893 yen ● Travel Time: about 2½ hours ● Fare: Adult 3,195 yen

**Bus**

**Haneda Airport ▶ Nikkō City**  
● Travel Time: 2½ to 3½ hours  
● Fare: 3,600 yen (Children: half price)

Haneda Airport - (by limousine bus) - JR Tobu Utsunomiya Station or environs  
\*Requires reservation made at least one day before departure date.