

PROJECT SOLUTIONS PTY LTD PO BOX 851 MITTAGONG NSW 2575

mob: 0416 156 962 info@projectsolutions.com.au www.projectsolutions.com.au

Established 2000.

# 8 & 10 Johnston Crescent, Horsley Park NSW 2175

## ESR - Horsley Logistics Park

## **DILAPIDATION REPORT**



For Hansen Yuncken Pty. Limited

13<sup>th</sup> May 2021

Hansen Yuncken Job No.: SC140

**Development Application Number: SSD-10436** 

Project Solutions Job No: 21118

PROJECT SOLUTIONS PTY LIMITED

## Table of Contents

		Page
1.0	INTRODUCTION	3
2.0	SCOPE OF WORKS	3
3.0	SITE DESCRIPTION	4
4.0	OBSERVATIONS	5
5.0	CONCLUSIONS	7

### APPENDIX A – Site Plan

### APPENDIX B – Photographic Record of the Findings

Property	Pages
Covering Pages	1 to 14
Historic record of the site	15 to 23
Johnston Crescent – Western side – Heading north	24 to 174
Johnston Crescent – Eastern side – Heading south	174 to 261

### 1.0 INTRODUCTION

This report has been prepared from notes and photographic evidence obtained by a visual inspection of the below-mentioned areas. Project Solutions Pty. Limited has compiled the report acting on behalf of Hansen Yuncken Pty. Limited.

The report aims to record the existing condition of the public property deemed to be within a potential zone of influence prior to the commencement of works associated with development of Lots 201 & 204 / DP 1244593. The report has been compiled in accordance with condition 17 (b) from the development consent application no. SSD-10436.

In summary: -

Engaging Company:	Hansen Yuncken Pty. Limited.		
Contract Site:	Lots 201 & 204 / DP 1244593.		
	8 & 10 Johnston Crescent, Horsley Park NSW 2175		
Application No.	SSD-10436		
Date of Survey:	13 <sup>th</sup> May 2021		
Areas Surveyed:	Historic record of the site.		
	Johnston Crescent – adjacent public property.		
	Johnston Crescent – public property on approach to the development.		

The particulars set out in this report are for the exclusive use of Hansen Yuncken Pty. Limited. We accept no responsibility as a result of the use of this report by any other party. This report shall not be construed as a certificate or warranty of the areas surveyed. Refer to the disclaimer within the report.

## 2.0 SCOPE OF WORKS

The purpose of the report was to note and record the existing status of the public infrastructure adjacent to the site and extending 250m past the site boundaries.

The Dilapidation Report shall be used amongst other means to assess the responsibility for any damage and / or making good arising out of the construction works to the areas listed above. The report is to provide a basis of discussion should it be alleged that the construction works has contributed to damage to any of the surveyed areas.

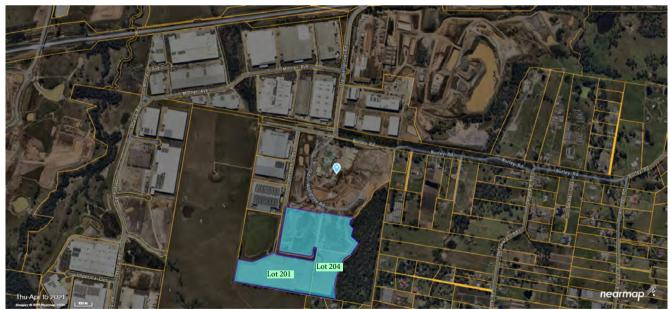
## 3.0 SITE DESCRIPTION

The site is located at 8 & 10 Johnston Crescent, Horsley Park (Lots 201 & 204 / DP 1244593) NSW 2175.

The development of the site is for the construction, fit-out and operation or eight warehouse and distribution tenancies in four buildings with a total gross floor area (GFA) of 112,819m<sup>2</sup> including offices, loading docks, hardstand areas, truck and car parking areas, landscaping, associated infrastructure and signage.

At the time of the inspection, the site was a vacant flat site enclosed with a cyclone mesh fence.

The site's location can be seen in the following satellite image:-



Ref: Near maps

### 4.0 OBSERVATIONS

The main component of the report is the photographic and written evidence within appendix 'B' of this report.

The issued USB flash drive contains the following files: -

- The photographic / written reports (PDF).
  - a. Also includes a 'Geotagged report' illustrating the approximate location of each photograph taken of the external areas.
- The photographs used in the report (JPG's).
  - a. The Jpeg photographs on the USB flash drive are 36 mega-pixels to allow for greater resolution if a photo needs to be enlarged and viewed in greater clarity.

Note: the report should only be used to identify a particular photograph, which may require greater inspection. If a photo is required to be viewed in greater clarity, the relevant photograph/s can then be sourced on the issued USB flash drive and enlarged.

The photographs recording the external areas have been "Geotagged". To make use of this application, ensure that "Google Earth" has been installed on your computer. You will find the "Geotagged Report.kmz" file on the issued USB flash drive.

1. Open the ".kmz" file on the USB flash drive.

2. The application will launch in "Google Earth" (if installed on your computer).

3. You will note a series of numbered thumbnail photographs within and around the construction site, by clicking on an arrow the applicable photograph, taken in that approximate location will be revealed.

Note: this is an interactive file to be accessed on a computer via Google Earth and <u>not</u> from a visual interpretation of the screenshot of the 'Geotagged Report' on the following page.

*Note: the 'Google-Earth' satellite image is outdated by several months.* 

# **ESR - Horsley Logistics Park**

Screenshot from the 'Geotagged Report'

PRO\_0289.JPG PRO\_0316.JPG PRO\_0285.JPG PRO\_0281.JPG PRO\_0282.JPG PRO\_0320.JPG PRO 0277.JPG PRO\_0274.JPG PRO\_0271.JPGO\_0323.JPG PRO 0264.JPG PRO-0326.JPG PRO 0260.IP PRO 0256 JPG PRO 0256 JPG PRO 0254 JPC PRO 0333 JPG PRO 0333 JPG 2RO\_0328.JPG PRO\_0248.JPG PRO\_0335.JPG PRO\_0245.JPG PRO 0242.IPG PRO\_0240.JPRO\_0339.JPG PRO\_0340.JPG PRO\_0233.JPGPRO\_0341.JPG PRO\_0230.JPGRO\_0343.JPG PRO\_0226.JPGPRO\_0345.JPG PRO 0222.JPGPRO 0347.JPG PRO 0219.JPGPRO\_0348.JPG PRO 0217.JPGPRO 0349.JPG PRO-0213.JPG PRO-0350.JPG PRO-0351.JPG PRO 0208.JPG PRO\_0206.JPG PRO\_0203.JPG PRO\_0200.JPG PRO\_0198.JPG\_\_PRO\_0357.JPG PRO\_0195.JPCPRO\_0362.JPG PRO 0191.JPG

PRO 0307.JPG

PRO. 0303.JPG PRO 0311.JPG

98.IPG

PRO\_0290.JPG

298.JPG O\_0295.JPC PRO\_0313.JPG

PRO 0189.JPG PRO 0365.JPG PRO 0186 JPG PRO 0380 JPG PRO 0392 JPG PRO 0188.JPG D\_0188.JPG PR0\_0186.JPG PRO\_0184.JPGPRO\_0179.JPG\_PRO\_0383.JPPRO\_0386.JPC PRO\_0184.JPGPRO\_0179.JPG\_PRO\_0383.JPPRO\_0386.JPC PRO-0173.JPG PRO 0391.JPG PRO\_0171.JPG\_PRO\_0144.JPG\_PRO\_0133.JPG PRO\_0404.JPG

PRO 0170.JPG PRO 0169.JPG

PRO-0008.JPG PRO 0481.JPG PRO 0015.IPG PRO 0012.JPG PRO 0017.JPG PRO\_04775JPG PRO\_0018.JPG PRO\_0473 JPGPRO 0019 JPG PRO\_0468.JPG PRO\_0467.JPG PRO\_0022.JPG PRO\_0465.JPG PRO\_0462.JPG PRO\_0029.JPG PRO\_0133.JPG PRO\_0404.JPG PRO\_0416.JPG PRO\_0428.JPG PRO\_0458.JPG PRO\_0033.JPG PRO\_0120.JPG PRO\_0100.JPG PRO\_0431.JPG PRO\_0443.JPG PRO\_0036.JPG PRO\_0111.JPC PRO\_0103.JPG PRO\_0431.JPG PRO\_0447.JPCPRO\_0451.JPGPRO\_LOT 204

Joogle Earth



PRO\_0104.JPG PRO\_0074.JPPRO\_0071.JPG PRO\_0450.JPG PRO\_0042.JN PRO\_0064.JPG PRO\_0056.JP(PRO\_0045.JPG PRO\_0058.JPC PRO\_0047.JPG PRO\_0048.JPG The report does not allow for: -

- Faults to inaccessible parts of the adjoining properties / buildings.
- Faults concealed behind permanent wall cladding (i.e. timber paneling or floor coverings)
- ✤ Any testing.
- ✤ Arborist reporting.
- Geotechnical or subsurface investigations.
- Faults not apparent on a visual inspection.
- Faults apparent only in different environmental or weather conditions.
- Latent faults not apparent at the time of the inspection.
- Inspection of roof and sub floor voids or areas deemed dangerous to inspect.
- Pest inspection report.
- Inspection of Building services, plant and machinery.
- Requirements of the Building Code of Australia.
- Distribution of reports to parties other than our Client.

## 5.0 CONCLUSIONS

A record of the condition of the areas as of the 13<sup>th</sup> May 2021 has been presented. The findings are illustrated in the photographs bound within Appendix B of this report.

The following items may be referred to should a need arise to review this report: -

- 1. Project North the cardinal compass points referenced within the report has Johnston Crescent running east-west on the northern side of the site.
- 2. The photographs illustrated in the 'geotagged report' are those which the camera had contact with the 'tagging satellite'. In some instances this contact can be lost through interference (electronic, magnetic, phone towers etc) and photos may not be tagged and illustrated within the report.
- 3. We suggest using the 'Geotagged Report' to source a photograph recording a particular area.
- 4. All roads recorded as part of this report were inspected and photographed by travelling in a direct route along one side of the road and then returning and travelling along the opposite or same side of the road.
- 5. The annotations beneath each photograph recording the adjacent public property reference the pole numbers of the light poles bordering the road.
- 6. Besides using the 'Geotagged Report' to assist in the location of a particular photograph, we also suggest that you refer to the previous series of photographs in the report.

7. There are considerable and comparable sized developments under construction also bordering and utilising Johnston Crescent.

In the best interest of all parties associated with this development a declaration for signing has been prepared on the following page.

## SIGN-OFF SHEET

I / we believe that the written and photographic report is a true record of the existing condition of the following properties / areas as of the  $13^{th}$  May 2021.

	<u>Areas Surveyed</u> :	🍘 Historic rec	cord of the site.		
		🗭 Johnston Cr	Johnston Crescent – adjacent public property.		
		developme	rescent – public property on approach to the ent.		
Sig	gned		Date		
	<b>m</b> a				
0n	behalf of				
Sig	gned		Date		
Na	me				
On	behalf of				
Sig	gned		Date		
Na	me				
On	behalf of				
Sig	gned		Date		
Na	me				
0n	behalf of				

We wish you every success with the development of this project. Thank you for choosing Project Solutions Pty. Limited to conduct your 'Dilapidation Reporting'. Please do not hesitate to contact the undersigned if you have any questions associated with the contents of this report.

The inspection and report compilation have been conducted by the undersigned. I have a Bach. of Building (UNSW 1993) and have been conducting construction reporting since 2000.

Yours faithfully, <u>Project Solutions Pty. Limited</u>

Douglas Sandilands Director

### **DISCLAIMER**

Reports produced by Project Solutions Pty Ltd are prepared for a particular Client's objectives and are based on a specific scope, conditions and limitations, as agreed between Project Solutions and the Client. Information and / or report(s) prepared by Project Solutions may not be suitable for uses other than the original intended objective. No parties other than the Client should use any information and/or report(s) without first conferring with Project Solutions.

The information and/or reports prepared by Project Solutions should not be reproduced, presented or reviewed except in full. Before passing on to a third party any information and / or reports by Project Solutions, the Client is to fully inform the third party of the objective and scope and any limitations and conditions, including any other relevant information which applies to the material prepared by Project Solutions.

This survey and accompanying photographs is intended to present, as reasonably as possible, a record of the condition, by visible inspection only, of the aforementioned properties / areas.

The Client must also satisfy themselves that the report is accurate and contains no omissions. Project Solutions disclaims all responsibility for any loss whatsoever occasioned by any error in, or omission from this report.

# Appendix A

## Site Plan

APPENDIX 1 DEVELOPMENT LAYOUT PLANS

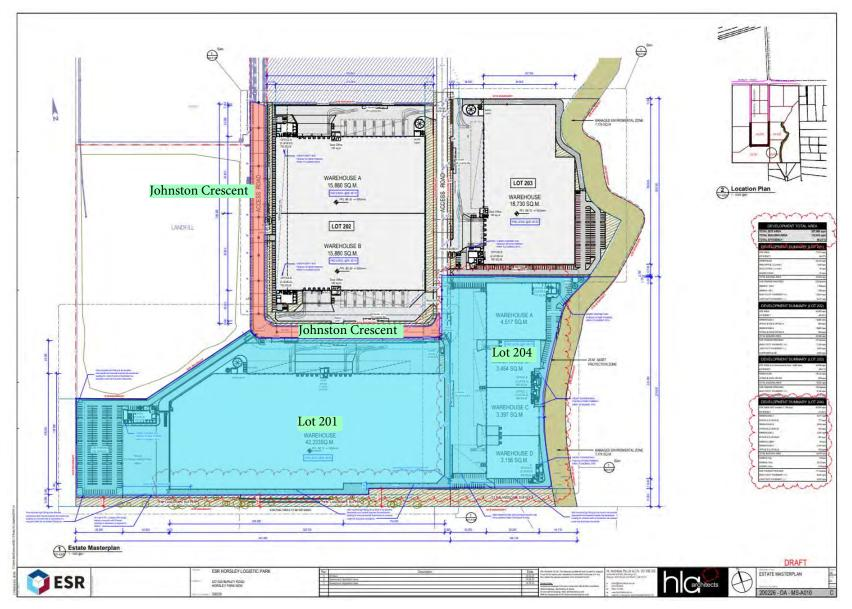


Figure 1: Site Plan

# Appendix B

# Photographic Record of the Findings



PRO\_0170.jpg

ESR Horsley Logistics Park. Historic record of the site prior to the commencement of works by Hansen Yuncken Pty. Limited.



ESR Horsley Logistics Park. Historic record of the site prior to the commencement of works by Hansen Yuncken Pty. Limited.



ESR Horsley Logistics Park. Historic record of the site prior to the commencement of works by Hansen Yuncken Pty. Limited. Visible on site services.



ESR Horsley Logistics Park. Historic record of the site prior to the commencement of works by Hansen Yuncken Pty. Limited. Visible on site services.



PRO\_0169.jpg

ESR Horsley Logistics Park. Historic record of the site prior to the commencement of works by Hansen Yuncken Pty. Limited. Visible on site services.



ESR Horsley Logistics Park. Historic record of the site prior to the commencement of works by Hansen Yuncken Pty. Limited. Visible on site services.



ESR Horsley Logistics Park. Historic record of the site prior to the commencement of works by Hansen Yuncken Pty. Limited. Visible on site services.



ESR Horsley Logistics Park. Historic record of the site prior to the commencement of works by Hansen Yuncken Pty. Limited.



ESR Horsley Logistics Park. Historic record of the site prior to the commencement of works by Hansen Yuncken Pty. Limited.



ESR Horsley Logistics Park. Historic record of the site prior to the commencement of works by Hansen Yuncken Pty. Limited.



ESR Horsley Logistics Park. Historic record of the site prior to the commencement of works by Hansen Yuncken Pty. Limited.



ESR Horsley Logistics Park. Historic record of the site prior to the commencement of works by Hansen Yuncken Pty. Limited.

13/5/2021

PRO\_0489.jpg



ESR Horsley Logistics Park. Historic record of the site prior to the commencement of works by Hansen Yuncken Pty. Limited.



ESR Horsley Logistics Park. Historic record of the site prior to the commencement of works by Hansen Yuncken Pty. Limited.

13/5/2021



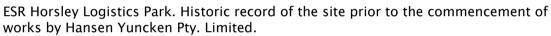
ESR Horsley Logistics Park. Historic record of the site prior to the commencement of works by Hansen Yuncken Pty. Limited.



ESR Horsley Logistics Park. Historic record of the site prior to the commencement of works by Hansen Yuncken Pty. Limited.

PRO\_0491.jpg







ESR Horsley Logistics Park. Historic record of the site prior to the commencement of works by Hansen Yuncken Pty. Limited.



Johnston Crescent. Area adjacent to ESR Horsley Logistics Park. Eastern end of the Crescent. Area of the turning circle.



Johnston Crescent. Area adjacent to ESR Horsley Logistics Park. Eastern end of the Crescent. Turning circle. Area of light pole no. 957691.





Johnston Crescent. Area adjacent to ESR Horsley Logistics Park. Eastern end of the Crescent. Turning circle. Light pole no. 957691.



Johnston Crescent. Area adjacent to ESR Horsley Logistics Park. Eastern end of the Crescent. Turning circle. Light pole no. 957691. Pole ID.



Johnston Crescent. Area adjacent to ESR Horsley Logistics Park. Eastern end of the Crescent. Turning circle. Area of light pole no. 957691.



Johnston Crescent. Area adjacent to ESR Horsley Logistics Park. Eastern end of the Crescent. Turning circle. Area of light pole no. 957691.

13/5/2021



PRO\_0008.jpg

Johnston Crescent. Area adjacent to ESR Horsley Logistics Park. Eastern end of the Crescent. Area between light pole no. 957691 and 957690. Heading south along the eastern side of the Crescent.



PRO\_0010.jpg



Johnston Crescent. Area adjacent to ESR Horsley Logistics Park. Eastern end of the Crescent. Area between light pole no. 957691 and 957690. Heading south along the eastern side of the Crescent. Area of the crossover to the site.



Johnston Crescent. Area adjacent to ESR Horsley Logistics Park. Eastern end of the Crescent. Area between light pole no. 957691 and 957690. Heading south along the eastern side of the Crescent. Area of the crossover to the site.



Johnston Crescent. Area adjacent to ESR Horsley Logistics Park. Eastern end of the Crescent. Area between light pole no. 957691 and 957690. Heading south along the eastern side of the Crescent. Area of the crossover to the site.



Johnston Crescent. Area adjacent to ESR Horsley Logistics Park. Eastern end of the Crescent. Area between light pole no. 957691 and 957690. Heading south along the eastern side of the Crescent. Area of the crossover to the site.



Johnston Crescent. Area adjacent to ESR Horsley Logistics Park. Eastern end of the Crescent. Area between light pole no. 957691 and 957690. Heading south along the eastern side of the Crescent. Area of the crossover to the site.



PRO\_0014.jpg



Johnston Crescent. Area adjacent to ESR Horsley Logistics Park. Eastern end of the Crescent. Area between light pole no. 957691 and 957690. Heading south along the eastern side of the Crescent. Area of the crossover to the site.



Johnston Crescent. Area adjacent to ESR Horsley Logistics Park. Eastern end of the Crescent. Area between light pole no. 957691 and 957690. Heading south along the eastern side of the Crescent. Area of the crossover to the site.







Johnston Crescent. Area adjacent to ESR Horsley Logistics Park. Eastern end of the Crescent. Area between light pole no. 957691 and 957690. Heading south along the eastern side of the Crescent.



Johnston Crescent. Area adjacent to ESR Horsley Logistics Park. Eastern end of the Crescent. Area between light pole no. 957691 and 957690. Heading south along the eastern side of the Crescent.



Johnston Crescent. Area adjacent to ESR Horsley Logistics Park. Eastern end of the Crescent. Area between light pole no. 957691 and 957690. Heading south along the eastern side of the Crescent.



Johnston Crescent. Area adjacent to ESR Horsley Logistics Park. Eastern end of the Crescent. Area between light pole no. 957691 and 957690. Heading south along the eastern side of the Crescent.



Johnston Crescent. Area adjacent to ESR Horsley Logistics Park. Eastern end of the Crescent. Area between light pole no. 957691 and 957690. Heading south along the eastern side of the Crescent.



Johnston Crescent. Area adjacent to ESR Horsley Logistics Park. Eastern end of the Crescent. Area between light pole no. 957691 and 957690. Heading south along the eastern side of the Crescent.

PRO\_0022.jpg



Johnston Crescent. Area adjacent to ESR Horsley Logistics Park. Eastern end of the Crescent. Area between light pole no. 957691 and 957690. Heading south along the eastern side of the Crescent. Hydrant valve.





PRO\_0026.jpg

Johnston Crescent. Area adjacent to ESR Horsley Logistics Park. Eastern end of the Crescent. Area between light pole no. 957691 and 957690. Heading south along the eastern side of the Crescent.



Johnston Crescent. Area adjacent to ESR Horsley Logistics Park. Eastern end of the Crescent. Area between light pole no. 957691 and 957690. Heading south along the eastern side of the Crescent. Hydrant valve.



PRO\_0028.jpg

Johnston Crescent. Area adjacent to ESR Horsley Logistics Park. Eastern end of the Crescent. Area between light pole no. 957691 and 957690. Heading south along the eastern side of the Crescent. Street sign.



Johnston Crescent. Area adjacent to ESR Horsley Logistics Park. Eastern end of the Crescent. Area between light pole no. 957691 and 957690. Heading south along the eastern side of the Crescent.

13/5/2021



Johnston Crescent. Area adjacent to ESR Horsley Logistics Park. Eastern end of the Crescent. Light pole no. 957690. Heading south along the eastern side of the Crescent.







Johnston Crescent. Area adjacent to ESR Horsley Logistics Park. Eastern end of the Crescent. Light pole no. 957690. Heading south along the eastern side of the Crescent.



Johnston Crescent. Area adjacent to ESR Horsley Logistics Park. Eastern end of the Crescent. Area between light pole no. 957690 and 957689. Heading south along the eastern side of the Crescent. Bend in the road.



Johnston Crescent. Area adjacent to ESR Horsley Logistics Park. Eastern end of the Crescent. Area between light pole no. 957690 and 957689. Heading south along the eastern side of the Crescent. Bend in the road.



Johnston Crescent. Area adjacent to ESR Horsley Logistics Park. Eastern end of the Crescent. Area between light pole no. 957690 and 957689. Heading south along the eastern side of the Crescent. Bend in the road.



Johnston Crescent. Area adjacent to ESR Horsley Logistics Park. Eastern end of the Crescent. Area between light pole no. 957690 and 957689. Heading south along the eastern side of the Crescent. Bend in the road.



Johnston Crescent. Area adjacent to ESR Horsley Logistics Park. Eastern end of the Crescent. Area between light pole no. 957690 and 957689. Heading south along the eastern side of the Crescent. Bend in the road.

13/5/2021 PRO\_0038.jpg

Johnston Crescent. Area adjacent to ESR Horsley Logistics Park. Eastern end of the Crescent. Area between light pole no. 957690 and 957689. Heading south along the eastern side of the Crescent. Bend in the road.



PRO\_0039.jpg

Johnston Crescent. Area adjacent to ESR Horsley Logistics Park. Eastern end of the Crescent. Area between light pole no. 957690 and 957689. Heading south along the eastern side of the Crescent. Bend in the road.



Johnston Crescent. Area adjacent to ESR Horsley Logistics Park. Eastern end of the Crescent. Area between light pole no. 957690 and 957689. Heading south along the eastern side of the Crescent. Bend in the road.



Johnston Crescent. Area adjacent to ESR Horsley Logistics Park. Eastern end of the Crescent. Area between light pole no. 957690 and 957689. Heading south along the eastern side of the Crescent. Bend in the road.



Johnston Crescent. Area adjacent to ESR Horsley Logistics Park. Eastern end of the Crescent. Area between light pole no. 957690 and 957689. Heading south along the eastern side of the Crescent. Bend in the road.



Johnston Crescent. Area adjacent to ESR Horsley Logistics Park. Eastern end of the Crescent. Area between light pole no. 957690 and 957689. Heading south along the eastern side of the Crescent. Bend in the road.



Johnston Crescent. Area adjacent to ESR Horsley Logistics Park. Southern end of the Crescent. Area between light pole no. 957690 and 957689. Heading west along the eastern side of the Crescent. Bend in the road.



Johnston Crescent. Area adjacent to ESR Horsley Logistics Park. Southern end of the Crescent. Area between light pole no. 957690 and 957689. Heading west along the southern side of the Crescent. Bend in the road.

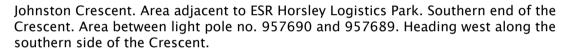


Johnston Crescent. Area adjacent to ESR Horsley Logistics Park. Southern end of the Crescent. Area between light pole no. 957690 and 957689. Heading west along the southern side of the Crescent.



Johnston Crescent. Area adjacent to ESR Horsley Logistics Park. Southern end of the Crescent. Area between light pole no. 957690 and 957689. Heading west along the southern side of the Crescent.







Johnston Crescent. Area adjacent to ESR Horsley Logistics Park. Southern end of the Crescent. Area between light pole no. 957690 and 957689. Heading west along the southern side of the Crescent.



Johnston Crescent. Area adjacent to ESR Horsley Logistics Park. Southern end of the Crescent. Area between light pole no. 957690 and 957689. Heading west along the southern side of the Crescent.





Johnston Crescent. Area adjacent to ESR Horsley Logistics Park. Southern end of the Crescent. Area between light pole no. 957690 and 957689. Heading west along the southern side of the Crescent.





Johnston Crescent. Area adjacent to ESR Horsley Logistics Park. Southern end of the Crescent. Area between light pole no. 957690 and 957689. Heading west along the southern side of the Crescent.



Johnston Crescent. Area adjacent to ESR Horsley Logistics Park. Southern end of the Crescent. Area between light pole no. 957690 and 957689. Heading west along the southern side of the Crescent.



Johnston Crescent. Area adjacent to ESR Horsley Logistics Park. Southern end of the Crescent. Area between light pole no. 957690 and 957689. Heading west along the southern side of the Crescent.

13/5/2021

Johnston Crescent. Area adjacent to ESR Horsley Logistics Park. Southern end of the Crescent. Area between light pole no. 957690 and 957689. Heading west along the southern side of the Crescent.



Johnston Crescent. Area adjacent to ESR Horsley Logistics Park. Southern end of the Crescent. Area between light pole no. 957690 and 957689. Heading west along the southern side of the Crescent.

13/5/2021 - Inter OGISTICSPA

Johnston Crescent. Area adjacent to ESR Horsley Logistics Park. Southern end of the Crescent. Area between light pole no. 957690 and 957689. Heading west along the southern side of the Crescent.



Johnston Crescent. Area adjacent to ESR Horsley Logistics Park. Southern end of the Crescent. Area between light pole no. 957690 and 957689. Heading west along the southern side of the Crescent.

13/5/2021



Johnston Crescent. Area adjacent to ESR Horsley Logistics Park. Southern end of the Crescent. Area between light pole no. 957690 and 957689. Heading west along the southern side of the Crescent.

13/5/2021



PRO\_0061.jpg

Johnston Crescent. Area adjacent to ESR Horsley Logistics Park. Southern end of the Crescent. Area between light pole no. 957690 and 957689. Heading west along the southern side of the Crescent. Slight lean on the street sign.



Johnston Crescent. Area adjacent to ESR Horsley Logistics Park. Southern end of the Crescent. Area between light pole no. 957690 and 957689. Heading west along the southern side of the Crescent.







Johnston Crescent. Area adjacent to ESR Horsley Logistics Park. Southern end of the Crescent. Area between light pole no. 957690 and 957689. Heading west along the southern side of the Crescent. Vehicle tracks on the nature strip.



PRO\_0065.jpg



Johnston Crescent. Area adjacent to ESR Horsley Logistics Park. Southern end of the Crescent. Area between light pole no. 957690 and 957689. Heading west along the southern side of the Crescent. Vehicle tracks on the nature strip.

13/5/2021 R.COM/HORSLEYPARK PRO\_0066.jpg

Johnston Crescent. Area adjacent to ESR Horsley Logistics Park. Southern end of the Crescent. Area between light pole no. 957690 and 957689. Heading west along the southern side of the Crescent. Vehicle tracks on the nature strip.

13/5/2021



Johnston Crescent. Area adjacent to ESR Horsley Logistics Park. Southern end of the Crescent. Light pole no. 957689. Heading west along the southern side of the Crescent.



Johnston Crescent. Area adjacent to ESR Horsley Logistics Park. Southern end of the Crescent. Light pole no. 957689. Heading west along the southern side of the Crescent.



Johnston Crescent. Area adjacent to ESR Horsley Logistics Park. Southern end of the Crescent. Area of light pole no. 957689. Heading west along the southern side of the Crescent. NBN service pit.



Johnston Crescent. Area adjacent to ESR Horsley Logistics Park. Southern end of the Crescent. Area between light pole no. 957689 and 957688. Heading west along the southern side of the Crescent.



Johnston Crescent. Area adjacent to ESR Horsley Logistics Park. Southern end of the Crescent. Area between light pole no. 957689 and 957688. Heading west along the southern side of the Crescent.



Johnston Crescent. Area adjacent to ESR Horsley Logistics Park. Southern end of the Crescent. Area between light pole no. 957689 and 957688. Heading west along the southern side of the Crescent.

13/5/2021



Johnston Crescent. Area adjacent to ESR Horsley Logistics Park. Southern end of the Crescent. Area between light pole no. 957689 and 957688. Heading west along the southern side of the Crescent.



Johnston Crescent. Area adjacent to ESR Horsley Logistics Park. Southern end of the Crescent. Area between light pole no. 957689 and 957688. Heading west along the southern side of the Crescent.



Johnston Crescent. Area adjacent to ESR Horsley Logistics Park. Southern end of the Crescent. Area between light pole no. 957689 and 957688. Heading west along the southern side of the Crescent.



Johnston Crescent. Area adjacent to ESR Horsley Logistics Park. Southern end of the Crescent. Area between light pole no. 957689 and 957688. Heading west along the southern side of the Crescent.



Johnston Crescent. Area adjacent to ESR Horsley Logistics Park. Southern end of the Crescent. Area between light pole no. 957689 and 957688. Heading west along the southern side of the Crescent.

13/5/2021



13/5/2021

Johnston Crescent. Area adjacent to ESR Horsley Logistics Park. Southern end of the Crescent. Area between light pole no. 957689 and 957688. Heading west along the southern side of the Crescent.



Johnston Crescent. Area adjacent to ESR Horsley Logistics Park. Southern end of the Crescent. Area between light pole no. 957689 and 957688. Heading west along the southern side of the Crescent.

13/5/2021



Johnston Crescent. Area adjacent to ESR Horsley Logistics Park. Southern end of the Crescent. Area between light pole no. 957689 and 957688. Heading west along the southern side of the Crescent.

13/5/2021

PRO\_0080.jpg



Johnston Crescent. Area adjacent to ESR Horsley Logistics Park. Southern end of the Crescent. Area between light pole no. 957689 and 957688. Heading west along the southern side of the Crescent.

13/5/2021



Johnston Crescent. Area adjacent to ESR Horsley Logistics Park. Southern end of the Crescent. Area between light pole no. 957689 and 957688. Heading west along the southern side of the Crescent.

13/5/2021



Johnston Crescent. Area adjacent to ESR Horsley Logistics Park. Southern end of the Crescent. Area between light pole no. 957689 and 957688. Heading west along the southern side of the Crescent.

13/5/2021



PRO\_0084.jpg

Johnston Crescent. Area adjacent to ESR Horsley Logistics Park. Southern end of the Crescent. Area between light pole no. 957689 and 957688. Heading west along the southern side of the Crescent.





Johnston Crescent. Area adjacent to ESR Horsley Logistics Park. Southern end of the Crescent. Area between light pole no. 957689 and 957688. Heading west along the southern side of the Crescent.



Johnston Crescent. Area adjacent to ESR Horsley Logistics Park. Southern end of the Crescent. Area between light pole no. 957689 and 957688. Heading west along the southern side of the Crescent.



13/5/2021



Johnston Crescent. Area adjacent to ESR Horsley Logistics Park. Southern end of the Crescent. Area between light pole no. 957689 and 957688. Heading west along the southern side of the Crescent.

13/5/2021



PRO\_0089.jpg

Johnston Crescent. Area adjacent to ESR Horsley Logistics Park. Southern end of the Crescent. Area between light pole no. 957689 and 957688. Heading west along the southern side of the Crescent.



Johnston Crescent. Area adjacent to ESR Horsley Logistics Park. Southern end of the Crescent. Area between light pole no. 957689 and 957688. Heading west along the southern side of the Crescent.



PRO\_0091.jpg

Johnston Crescent. Area adjacent to ESR Horsley Logistics Park. Southern end of the Crescent. Area between light pole no. 957689 and 957688. Heading west along the southern side of the Crescent.



Johnston Crescent. Area adjacent to ESR Horsley Logistics Park. Southern end of the Crescent. Area between light pole no. 957689 and 957688. Heading west along the southern side of the Crescent.

13/5/2021



PRO\_0093.jpg

Johnston Crescent. Area adjacent to ESR Horsley Logistics Park. Southern end of the Crescent. Area between light pole no. 957689 and 957688. Heading west along the southern side of the Crescent.





Johnston Crescent. Area adjacent to ESR Horsley Logistics Park. Southern end of the Crescent. Area between light pole no. 957689 and 957688. Heading west along the southern side of the Crescent. Crossover to the site access gates.





13/5/2021



Johnston Crescent. Area adjacent to ESR Horsley Logistics Park. Southern end of the Crescent. Area between light pole no. 957689 and 957688. Heading west along the southern side of the Crescent. Crossover to the site access gates.





Johnston Crescent. Area adjacent to ESR Horsley Logistics Park. Southern end of the Crescent. Area between light pole no. 957689 and 957688. Heading west along the southern side of the Crescent. Crossover to the site access gates.

Johnston Crescent. Area adjacent to ESR Horsley Logistics Park. Southern end of the Crescent. Area between light pole no. 957689 and 957688. Heading west along the southern side of the Crescent. Crossover to the site access gates.



PRO\_0099.jpg



Johnston Crescent. Area adjacent to ESR Horsley Logistics Park. Southern end of the Crescent. Area between light pole no. 957689 and 957688. Heading west along the southern side of the Crescent. Crossover to the site access gates.

13/5/2021



Johnston Crescent. Area adjacent to ESR Horsley Logistics Park. Southern end of the Crescent. Area between light pole no. 957689 and 957688. Heading west along the southern side of the Crescent. Crossover to the site access gates.

13/5/2021

PRO\_0100.jpg



13/5/2021



PRO\_0102.jpg

Johnston Crescent. Area adjacent to ESR Horsley Logistics Park. Southern end of the Crescent. Area between light pole no. 957689 and 957688. Heading west along the southern side of the Crescent. Crossover to the site access gates.









Johnston Crescent. Area adjacent to ESR Horsley Logistics Park. Southern end of the Crescent. Area between light pole no. 957689 and 957688. Heading west along the southern side of the Crescent. Crossover to the site access gates. Damaged concrete paving.



Johnston Crescent. Area adjacent to ESR Horsley Logistics Park. Southern end of the Crescent. Area between light pole no. 957689 and 957688. Heading west along the southern side of the Crescent. Crossover to the site access gates. Damaged concrete paving.

13/5/2021

PRO\_0105.jpg

13/5/2021

PRO\_0106.jpg

Johnston Crescent. Area adjacent to ESR Horsley Logistics Park. Southern end of the Crescent. Area between light pole no. 957689 and 957688. Heading west along the southern side of the Crescent. Crossover to the site access gates. Damaged concrete paving.



Johnston Crescent. Area adjacent to ESR Horsley Logistics Park. Southern end of the Crescent. Area between light pole no. 957689 and 957688. Heading west along the southern side of the Crescent. Crossover to the site access gates. Cracked concrete paving.

13/5/2021



Johnston Crescent. Area adjacent to ESR Horsley Logistics Park. Southern end of the Crescent. Area between light pole no. 957689 and 957688. Heading west along the southern side of the Crescent. Crossover to the site access gates.



Johnston Crescent. Area adjacent to ESR Horsley Logistics Park. Southern end of the Crescent. Area of light pole no. 957688. Heading west along the southern side of the Crescent. Area adjacent to the crossover to the site access gates. Street sign.



PRO\_0110.jpg

Johnston Crescent. Area adjacent to ESR Horsley Logistics Park. Southern end of the Crescent. Light pole no. 957688. Heading west along the southern side of the Crescent. Area adjacent to the crossover to the site access gates.



Johnston Crescent. Area adjacent to ESR Horsley Logistics Park. Southern end of the Crescent. Light pole no. 957688. Heading west along the southern side of the Crescent. Area adjacent to the crossover to the site access gates.



Johnston Crescent. Area adjacent to ESR Horsley Logistics Park. Southern end of the Crescent. Area between light pole no. 957688 and 957687. Heading west along the southern side of the Crescent.

13/5/2021



Johnston Crescent. Area adjacent to ESR Horsley Logistics Park. Southern end of the Crescent. Area between light pole no. 957688 and 957687. Heading west along the southern side of the Crescent.



Johnston Crescent. Area adjacent to ESR Horsley Logistics Park. Southern end of the Crescent. Area between light pole no. 957688 and 957687. Heading west along the southern side of the Crescent.

13/5/2021



Johnston Crescent. Area adjacent to ESR Horsley Logistics Park. Southern end of the Crescent. Area between light pole no. 957688 and 957687. Heading west along the southern side of the Crescent.



PRO\_0116.jpg







Johnston Crescent. Area adjacent to ESR Horsley Logistics Park. Southern end of the Crescent. Area between light pole no. 957688 and 957687. Heading west along the southern side of the Crescent.

13/5/2021



PRO\_0119.jpg

13/5/2021 UNITIES

PRO\_0120.jpg

Johnston Crescent. Area adjacent to ESR Horsley Logistics Park. Southern end of the Crescent. Area between light pole no. 957688 and 957687. Heading west along the southern side of the Crescent.

13/5/2021



PRO\_0121.jpg



Johnston Crescent. Area adjacent to ESR Horsley Logistics Park. Southern end of the Crescent. Area between light pole no. 957688 and 957687. Heading west along the southern side of the Crescent.



PRO\_0123.jpg



Johnston Crescent. A

Johnston Crescent. Area adjacent to ESR Horsley Logistics Park. Southern end of the Crescent. Area between light pole no. 957688 and 957687. Heading west along the southern side of the Crescent.



Johnston Crescent. Area adjacent to ESR Horsley Logistics Park. Southern end of the Crescent. Area between light pole no. 957688 and 957687. Heading west along the southern side of the Crescent.

13/5/2021



PRO\_0125.jpg

13/5/2021



Johnston Crescent. Area adjacent to ESR Horsley Logistics Park. Southern end of the Crescent. Area between light pole no. 957688 and 957687. Heading west along the southern side of the Crescent.

13/5/2021





Johnston Crescent. Area adjacent to ESR Horsley Logistics Park. Southern end of the Crescent. Area between light pole no. 957688 and 957687. Heading west along the southern side of the Crescent.

13/5/2021



13/5/2021



PRO\_0130.jpg

Johnston Crescent. Area adjacent to ESR Horsley Logistics Park. Southern end of the Crescent. Area between light pole no. 957688 and 957687. Heading west along the southern side of the Crescent.

13/5/2021



Johnston Crescent. Area adjacent to ESR Horsley Logistics Park. Southern end of the Crescent. Area between light pole no. 957688 and 957687. Heading west along the southern side of the Crescent.



Johnston Crescent. Area adjacent to ESR Horsley Logistics Park. Southern end of the Crescent. Area between light pole no. 957688 and 957687. Heading west along the southern side of the Crescent.

13/5/2021



Johnston Crescent. Area adjacent to ESR Horsley Logistics Park. Southern end of the Crescent. Area between light pole no. 957688 and 957687. Heading west along the southern side of the Crescent.



Johnston Crescent. Area adjacent to ESR Horsley Logistics Park. Southern end of the Crescent. Area between light pole no. 957688 and 957687. Heading west along the southern side of the Crescent.





Johnston Crescent. Area adjacent to ESR Horsley Logistics Park. Southern end of the Crescent. Area between light pole no. 957688 and 957687. Heading west along the southern side of the Crescent.



Johnston Crescent. Area adjacent to ESR Horsley Logistics Park. Southern end of the Crescent. Area between light pole no. 957688 and 957687. Heading west along the southern side of the Crescent.







Johnston Crescent. Area adjacent to ESR Horsley Logistics Park. Southern end of the Crescent. Area between light pole no. 957688 and 957687. Heading west along the southern side of the Crescent. Area of recent works on the the NBN service.



Johnston Crescent. Area adjacent to ESR Horsley Logistics Park. Southern end of the Crescent. Area between light pole no. 957688 and 957687. Heading west along the southern side of the Crescent. Area of recent works on the the NBN service.

13/5/2021



Johnston Crescent. Area adjacent to ESR Horsley Logistics Park. Southern end of the Crescent. Area between light pole no. 957688 and 957687. Heading west along the southern side of the Crescent. Area of recent works on the the NBN service.

13/5/2021



Johnston Crescent. Area adjacent to ESR Horsley Logistics Park. Southern end of the Crescent. Area between light pole no. 957688 and 957687. Heading west along the southern side of the Crescent. Area of recent works on the the NBN service.

13/5/2021



Johnston Crescent. Area adjacent to ESR Horsley Logistics Park. Southern end of the Crescent. Area between light pole no. 957688 and 957687. Heading west along the southern side of the Crescent. Area of recent works on the the NBN service.



PRO\_0143.jpg



13/5/2021



Johnston Crescent. Area adjacent to ESR Horsley Logistics Park. Southern end of the Crescent. Area between light pole no. 957688 and 957687. Heading west along the southern side of the Crescent. Area of recent works on the the NBN service.

13/5/2021

PRO\_0144.jpg



Johnston Crescent. Area adjacent to ESR Horsley Logistics Park. Southern end of the Crescent. Area between light pole no. 957688 and 957687. Heading west along the southern side of the Crescent. Area of recent works on the the NBN service. Vehicle tracks on the nature strip.



Johnston Crescent. Area adjacent to ESR Horsley Logistics Park. Southern end of the Crescent. Area between light pole no. 957688 and 957687. Heading west along the southern side of the Crescent. Area of recent works on the the NBN service.



Johnston Crescent. Area adjacent to ESR Horsley Logistics Park. Southern end of the Crescent. Area of light pole no. 957687. Heading west along the southern side of the Crescent. Area of recent works on the the NBN service. Vehicle tracks on the nature strip.

PRO\_0148.jpg



Johnston Crescent. Area adjacent to ESR Horsley Logistics Park. Southern end of the Crescent. Area of light pole no. 957687. Heading west along the southern side of the Crescent. Area of recent works on the the NBN service.





Johnston Crescent. Area adjacent to ESR Horsley Logistics Park. Southern end of the Crescent. Light pole no. 957687. Heading west along the southern side of the Crescent. Pole ID.



Johnston Crescent. Area adjacent to ESR Horsley Logistics Park. Southern end of the Crescent. Area between light pole no. 957687 and 957686. Heading west along the southern side of the Crescent.



Johnston Crescent. Area adjacent to ESR Horsley Logistics Park. Southern end of the Crescent. Area between light pole no. 957687 and 957686. Heading west along the southern side of the Crescent.



Johnston Crescent. Area adjacent to ESR Horsley Logistics Park. Southern end of the Crescent. Area between light pole no. 957687 and 957686. Heading west along the southern side of the Crescent.



Johnston Crescent. Area adjacent to ESR Horsley Logistics Park. Southern end of the Crescent. Area between light pole no. 957687 and 957686. Heading west along the southern side of the Crescent.





Johnston Crescent. Area adjacent to ESR Horsley Logistics Park. Southern end of the Crescent. Area between light pole no. 957687 and 957686. Heading west along the southern side of the Crescent. Street sign.





Johnston Crescent. Area adjacent to ESR Horsley Logistics Park. Southern end of the Crescent. Area between light pole no. 957687 and 957686. Heading west along the southern side of the Crescent.

13/5/2021



Johnston Crescent. Area adjacent to ESR Horsley Logistics Park. Southern end of the Crescent. Area between light pole no. 957687 and 957686. Heading west along the southern side of the Crescent.

13/5/2021





Johnston Crescent. Area adjacent to ESR Horsley Logistics Park. Southern end of the Crescent. Area between light pole no. 957687 and 957686. Heading west along the southern side of the Crescent.





13/5/2021 NU.ESR.COM/HORSLEYPARK PRO\_0162.jpg

Johnston Crescent. Area adjacent to ESR Horsley Logistics Park. Southern end of the Crescent. Area between light pole no. 957687 and 957686. Heading west along the southern side of the Crescent.





Johnston Crescent. Area adjacent to ESR Horsley Logistics Park. Southern end of the Crescent. Area between light pole no. 957687 and 957686. Heading west along the southern side of the Crescent.



Johnston Crescent. Area adjacent to ESR Horsley Logistics Park. Southern end of the Crescent. Area between light pole no. 957687 and 957686. Heading west along the southern side of the Crescent.



Johnston Crescent. Area adjacent to ESR Horsley Logistics Park. Southern end of the Crescent. Area between light pole no. 957687 and 957686. Heading west along the southern side of the Crescent. Pedestrian access to the site.







Johnston Crescent. Area adjacent to ESR Horsley Logistics Park. Southern end of the Crescent. Area between light pole no. 957687 and 957686. Heading west along the southern side of the Crescent.





Johnston Crescent. Area adjacent to ESR Horsley Logistics Park. Southern end of the Crescent. Area between light pole no. 957687 and 957686. Heading west along the southern side of the Crescent. Bend in the road.








PRO\_0178.jpg

Johnston Crescent. Area adjacent to ESR Horsley Logistics Park. Southern end of the Crescent. Area between light pole no. 957687 and 957686. Heading west along the southern side of the Crescent. Bend in the road.



Johnston Crescent. Area adjacent to ESR Horsley Logistics Park. Southern end of the Crescent. Area between light pole no. 957687 and 957686. Heading west along the southern side of the Crescent. Bend in the road.



Johnston Crescent. Area adjacent to ESR Horsley Logistics Park. Southern end of the Crescent. Area between light pole no. 957687 and 957686. Heading west along the southern side of the Crescent. Bend in the road.



Johnston Crescent. Area adjacent to ESR Horsley Logistics Park. Southern end of the Crescent. Area between light pole no. 957687 and 957686. Heading west along the southern side of the Crescent. Bend in the road.

13/5/2021



Johnston Crescent. Area adjacent to ESR Horsley Logistics Park. Southern end of the Crescent. Area between light pole no. 957687 and 957686. Heading west along the southern side of the Crescent. Bend in the road. Vehicle tracks on the nature strip.





13/5/2021



Johnston Crescent. Area adjacent to ESR Horsley Logistics Park. Southern end of the Crescent. Area between light pole no. 957687 and 957686. Heading west along the southern side of the Crescent. Bend in the road. Vehicle tracks on the nature strip.



Johnston Crescent. Area adjacent to ESR Horsley Logistics Park. Southern end of the Crescent. Area between light pole no. 957687 and 957686. Heading west along the southern side of the Crescent. Bend in the road. Vehicle tracks on the nature strip.



Johnston Crescent. Area adjacent to ESR Horsley Logistics Park. Southern end of the Crescent. Area between light pole no. 957687 and 957686. Heading west along the southern side of the Crescent. Bend in the road. Vehicle tracks on the nature strip.



Johnston Crescent. Area adjacent to ESR Horsley Logistics Park. Southern end of the Crescent. Area between light pole no. 957687 and 957686. Heading west along the southern side of the Crescent. Bend in the road. Vehicle tracks on the nature strip.

13/5/2021



Johnston Crescent. Area adjacent to 6 Johnston Crescent (to the north of the site). Area between light pole no. 957687 and 957686. Heading north along the western side of the Crescent. Vehicle tracks on the nature strip.



Johnston Crescent. Area adjacent to 6 Johnston Crescent (to the north of the site). Area between light pole no. 957687 and 957686. Heading north along the western side of the Crescent. Vehicle tracks on the nature strip.



Johnston Crescent. Area adjacent to 6 Johnston Crescent (to the north of the site). Area between light pole no. 957687 and 957686. Heading north along the western side of the Crescent. Vehicle tracks on the nature strip.



Johnston Crescent. Area adjacent to 6 Johnston Crescent (to the north of the site). Area between light pole no. 957687 and 957686. Heading north along the western side of the Crescent.



Johnston Crescent. Area adjacent to 6 Johnston Crescent (to the north of the site). Area between light pole no. 957687 and 957686. Heading north along the western side of the Crescent. Vehicle tracks on the nature strip.





Johnston Crescent. Area adjacent to 6 Johnston Crescent (to the north of the site). Area between light pole no. 957687 and 957686. Heading north along the western side of the Crescent.

13/5/2021

Johnston Crescent. Area adjacent to 6 Johnston Crescent (to the north of the site). Area between light pole no. 957687 and 957686. Heading north along the western side of the Crescent.



Johnston Crescent. Area adjacent to 6 Johnston Crescent (to the north of the site). Light pole no. 957686. Heading north along the western side of the Crescent.



Johnston Crescent. Area adjacent to 6 Johnston Crescent (to the north of the site). Light pole no. 957686. Heading north along the western side of the Crescent. Pole ID.





PRO\_0198.jpg

Johnston Crescent. Area adjacent to 6 Johnston Crescent (to the north of the site). Area between light pole no. 957686 and 957685. Heading north along the western side of the Crescent. Mud on the lid of the services pit.







Johnston Crescent. Area adjacent to 6 Johnston Crescent (to the north of the site). Area between light pole no. 957686 and 957685. Heading north along the western side of the Crescent.





Johnston Crescent. Area adjacent to 6 Johnston Crescent (to the north of the site). Area between light pole no. 957686 and 957685. Heading north along the western side of the Crescent.



Johnston Crescent. Area adjacent to 6 Johnston Crescent (to the north of the site). Area between light pole no. 957686 and 957685. Heading north along the western side of the Crescent.



Johnston Crescent. Area adjacent to 6 Johnston Crescent (to the north of the site). Area between light pole no. 957686 and 957685. Heading north along the western side of the Crescent.



Johnston Crescent. Area adjacent to 6 Johnston Crescent (to the north of the site). Area between light pole no. 957686 and 957685. Heading north along the western side of the Crescent.



PRO\_0205.jpg

Johnston Crescent. Area adjacent to 6 Johnston Crescent (to the north of the site). Area between light pole no. 957686 and 957685. Heading north along the western side of the Crescent.



Johnston Crescent. Area adjacent to 6 Johnston Crescent (to the north of the site). Area between light pole no. 957686 and 957685. Heading north along the western side of the Crescent.







PRO\_0207.jpg

Johnston Crescent. Area adjacent to 6 Johnston Crescent (to the north of the site). Area between light pole no. 957686 and 957685. Heading north along the western side of the Crescent.



Johnston Crescent. Area adjacent to 6 Johnston Crescent (to the north of the site). Area between light pole no. 957686 and 957685. Heading north along the western side of the Crescent.





Johnston Crescent. Area adjacent to 6 Johnston Crescent (to the north of the site). Area between light pole no. 957686 and 957685. Heading north along the western side of the Crescent.



Johnston Crescent. Area adjacent to 6 Johnston Crescent (to the north of the site). Area between light pole no. 957686 and 957685. Heading north along the western side of the Crescent.

13/5/2021



Johnston Crescent. Area adjacent to 6 Johnston Crescent (to the north of the site). Area between light pole no. 957686 and 957685. Heading north along the western side of the Crescent.

13/5/2021



PRO\_0213.jpg

Johnston Crescent. Area adjacent to 6 Johnston Crescent (to the north of the site). Area between light pole no. 957686 and 957685. Heading north along the western side of the Crescent.



Johnston Crescent. Area adjacent to 6 Johnston Crescent (to the north of the site). Area between light pole no. 957686 and 957685. Heading north along the western side of the Crescent.



Johnston Crescent. Area adjacent to 6 Johnston Crescent (to the north of the site). Area between light pole no. 957686 and 957685. Heading north along the western side of the Crescent.



Johnston Crescent. Area adjacent to 6 Johnston Crescent (to the north of the site). Area between light pole no. 957686 and 957685. Heading north along the western side of the Crescent.




PRO\_0217.jpg

Johnston Crescent. Area adjacent to 6 Johnston Crescent (to the north of the site). Area between light pole no. 957686 and 957685. Heading north along the western side of the Crescent.



Johnston Crescent. Area adjacent to 6 Johnston Crescent (to the north of the site). Area between light pole no. 957686 and 957685. Heading north along the western side of the Crescent.



Johnston Crescent. Area adjacent to 6 Johnston Crescent (to the north of the site). Area between light pole no. 957686 and 957685. Heading north along the western side of the Crescent.

13/5/2021

Johnston Crescent. Area adjacent to 6 Johnston Crescent (to the north of the site). Area between light pole no. 957686 and 957685. Heading north along the western side of the Crescent.

13/5/2021





Johnston Crescent. Area adjacent to 6 Johnston Crescent (to the north of the site). Area between light pole no. 957686 and 957685. Heading north along the western side of the Crescent.



Johnston Crescent. Area adjacent to 6 Johnston Crescent (to the north of the site). Area between light pole no. 957686 and 957685. Heading north along the western side of the Crescent.



Johnston Crescent. Area adjacent to 6 Johnston Crescent (to the north of the site). Area between light pole no. 957686 and 957685. Heading north along the western side of the Crescent.




Johnston Crescent. Area adjacent to 6 Johnston Crescent (to the north of the site). Area between light pole no. 957686 and 957685. Heading north along the western side of the Crescent.




Johnston Crescent. Area adjacent to 6 Johnston Crescent (to the north of the site). Area between light pole no. 957686 and 957685. Heading north along the western side of the Crescent.



Johnston Crescent. Area adjacent to 6 Johnston Crescent (to the north of the site). Area between light pole no. 957686 and 957685. Heading north along the western side of the Crescent.



Johnston Crescent. Area adjacent to 6 Johnston Crescent (to the north of the site). Area between light pole no. 957686 and 957685. Heading north along the western side of the Crescent. Storm water drain.



Johnston Crescent. Area adjacent to 6 Johnston Crescent (to the north of the site). Area between light pole no. 957686 and 957685. Heading north along the western side of the Crescent. Storm water drain.

13/5/2021



Johnston Crescent. Area adjacent to 6 Johnston Crescent (to the north of the site). Area of light pole no. 957685. Heading north along the western side of the Crescent.



Johnston Crescent. Area adjacent to 6 Johnston Crescent (to the north of the site). Area of light pole no. 957685. Heading north along the western side of the Crescent.

13/5/2021




Johnston Crescent. Area adjacent to 6 Johnston Crescent (to the north of the site). Light pole no. 957685. Heading north along the western side of the Crescent.



Johnston Crescent. Area adjacent to 6 Johnston Crescent (to the north of the site). Light pole no. 957685. Heading north along the western side of the Crescent. Pole ID.



Johnston Crescent. Area adjacent to 6 Johnston Crescent (to the north of the site). Area between light pole no. 957685 and 957684. Heading north along the western side of the Crescent.





Johnston Crescent. Area adjacent to 6 Johnston Crescent (to the north of the site). Area between light pole no. 957685 and 957684. Heading north along the western side of the Crescent.





Johnston Crescent. Area adjacent to 6 Johnston Crescent (to the north of the site). Area between light pole no. 957685 and 957684. Heading north along the western side of the Crescent.




Johnston Crescent. Area adjacent to 6 Johnston Crescent (to the north of the site). Area between light pole no. 957685 and 957684. Heading north along the western side of the Crescent.

13/5/2021



Johnston Crescent. Area adjacent to 6 Johnston Crescent (to the north of the site). Area between light pole no. 957685 and 957684. Heading north along the western side of the Crescent.







Johnston Crescent. Area adjacent to 6 Johnston Crescent (to the north of the site). Area between light pole no. 957685 and 957684. Heading north along the western side of the Crescent.



Johnston Crescent. Area adjacent to 6 Johnston Crescent (to the north of the site). Area between light pole no. 957685 and 957684. Heading north along the western side of the Crescent.



Johnston Crescent. Area adjacent to 6 Johnston Crescent (to the north of the site). Area between light pole no. 957685 and 957684. Heading north along the western side of the Crescent.



Johnston Crescent. Area adjacent to 6 Johnston Crescent (to the north of the site). Area between light pole no. 957685 and 957684. Heading north along the western side of the Crescent.



Johnston Crescent. Area adjacent to 6 Johnston Crescent (to the north of the site). Area between light pole no. 957685 and 957684. Heading north along the western side of the Crescent.



Johnston Crescent. Area adjacent to 6 Johnston Crescent (to the north of the site). Area between light pole no. 957685 and 957684. Heading north along the western side of the Crescent.



Johnston Crescent. Area adjacent to 6 Johnston Crescent (to the north of the site). Area between light pole no. 957685 and 957684. Heading north along the western side of the Crescent.



Johnston Crescent. Area adjacent to 6 Johnston Crescent (to the north of the site). Area between light pole no. 957685 and 957684. Heading north along the western side of the Crescent.



Johnston Crescent. Area adjacent to 6 Johnston Crescent (to the north of the site). Area between light pole no. 957685 and 957684. Heading north along the western side of the Crescent.



PRO\_0251.jpg





Johnston Crescent. Area adjacent to 6 Johnston Crescent (to the north of the site). Area between light pole no. 957685 and 957684. Heading north along the western side of the Crescent.





Johnston Crescent. Area adjacent to 6 Johnston Crescent (to the north of the site). Area between light pole no. 957685 and 957684. Heading north along the western side of the Crescent.



13/5/2021

Johnston Crescent. Area adjacent to 6 Johnston Crescent (to the north of the site). Area between light pole no. 957685 and 957684. Heading north along the western side of the Crescent.





Johnston Crescent. Area adjacent to 6 Johnston Crescent (to the north of the site). Area between light pole no. 957685 and 957684. Heading north along the western side of the Crescent.

13/5/2021 PRO\_0256.jpg

Johnston Crescent. Area adjacent to 6 Johnston Crescent (to the north of the site). Area between light pole no. 957685 and 957684. Heading north along the western side of the Crescent. Cracked kerb.



Johnston Crescent. Area adjacent to 6 Johnston Crescent (to the north of the site). Area between light pole no. 957685 and 957684. Heading north along the western side of the Crescent.



Johnston Crescent. Area adjacent to 6 Johnston Crescent (to the north of the site). Area between light pole no. 957685 and 957684. Heading north along the western side of the Crescent.



13/5/2021

PRO\_0259.jpg

Johnston Crescent. Area adjacent to 6 Johnston Crescent (to the north of the site). Area between light pole no. 957685 and 957684. Heading north along the western side of the Crescent. Street sign.





Johnston Crescent. Area adjacent to 6 Johnston Crescent (to the north of the site). Area between light pole no. 957685 and 957684. Heading north along the western side of the Crescent.



Johnston Crescent. Area adjacent to 6 Johnston Crescent (to the north of the site). Area between light pole no. 957685 and 957684. Heading north along the western side of the Crescent.



Johnston Crescent. Area adjacent to 6 Johnston Crescent (to the north of the site). Area of light pole no. 957684. Heading north along the western side of the Crescent.



Johnston Crescent. Area adjacent to 6 Johnston Crescent (to the north of the site). Area of light pole no. 957684. Heading north along the western side of the Crescent. Lid to the NBN services pit.



PRO\_0264.jpg

Johnston Crescent. Area adjacent to 6 Johnston Crescent (to the north of the site). Light pole no. 957684. Heading north along the western side of the Crescent.



PRO\_0265.jpg

Johnston Crescent. Area adjacent to 6 Johnston Crescent (to the north of the site). Light pole no. 957684. Heading north along the western side of the Crescent. Pole ID.



13/5/2021

Johnston Crescent. Area adjacent to 6 Johnston Crescent (to the north of the site). Area between light pole no. 957684 and 900191. Heading north along the western side of the Crescent.



Johnston Crescent. Area adjacent to 6 Johnston Crescent (to the north of the site). Area between light pole no. 957684 and 900191. Heading north along the western side of the Crescent.



Johnston Crescent. Area adjacent to 6 Johnston Crescent (to the north of the site). Area between light pole no. 957684 and 900191. Heading north along the western side of the Crescent.



Johnston Crescent. Area adjacent to 6 Johnston Crescent (to the north of the site). Area between light pole no. 957684 and 900191. Heading north along the western side of the Crescent. Storm water drain.



Johnston Crescent. Area adjacent to 6 Johnston Crescent (to the north of the site). Area between light pole no. 957684 and 900191. Heading north along the western side of the Crescent.



Johnston Crescent. Area adjacent to 6 Johnston Crescent (to the north of the site). Area between light pole no. 957684 and 900191. Heading north along the western side of the Crescent.



Johnston Crescent. Area adjacent to 6 Johnston Crescent (to the north of the site). Area between light pole no. 957684 and 900191. Heading north along the western side of the Crescent.



Johnston Crescent. Area adjacent to 6 Johnston Crescent (to the north of the site). Area between light pole no. 957684 and 900191. Heading north along the western side of the Crescent.

13/5/2021



Johnston Crescent. Area adjacent to 6 Johnston Crescent (to the north of the site). Area between light pole no. 957684 and 900191. Heading north along the western side of the Crescent. Crossover to the property.



Johnston Crescent. Area adjacent to 6 Johnston Crescent (to the north of the site). Area between light pole no. 957684 and 900191. Heading north along the western side of the Crescent. Area of the crossover to the property.




Johnston Crescent. Area adjacent to 6 Johnston Crescent (to the north of the site). Area between light pole no. 957684 and 900191. Heading north along the western side of the Crescent. Area of the crossover to the property.





Johnston Crescent. Area adjacent to 6 Johnston Crescent (to the north of the site). Area between light pole no. 957684 and 900191. Heading north along the western side of the Crescent. Area of the crossover to the property.

13/5/2021



Johnston Crescent. Area adjacent to 6 Johnston Crescent (to the north of the site). Area between light pole no. 957684 and 900191. Heading north along the western side of the Crescent. Area of the crossover to the property.



Johnston Crescent. Area adjacent to 6 Johnston Crescent (to the north of the site). Area between light pole no. 957684 and 900191. Heading north along the western side of the Crescent. Area of the crossover to the property.

13/5/2021




Johnston Crescent. Area adjacent to 6 Johnston Crescent (to the north of the site). Area between light pole no. 957684 and 900191. Heading north along the western side of the Crescent. Area of the crossover to the property.



Johnston Crescent. Area adjacent to 6 Johnston Crescent (to the north of the site). Area between light pole no. 957684 and 900191. Heading north along the western side of the Crescent.



Johnston Crescent. Area adjacent to 6 Johnston Crescent (to the north of the site). Area between light pole no. 957684 and 900191. Heading north along the western side of the Crescent.



Johnston Crescent. Area adjacent to 6 Johnston Crescent (to the north of the site). Area between light pole no. 957684 and 900191. Heading north along the western side of the Crescent.



Johnston Crescent. Area adjacent to 6 Johnston Crescent (to the north of the site). Area between light pole no. 957684 and 900191. Heading north along the western side of the Crescent.



Johnston Crescent. Area adjacent to 6 Johnston Crescent (to the north of the site). Area between light pole no. 957684 and 900191. Heading north along the western side of the Crescent.



13/5/2021

Johnston Crescent. Area adjacent to 6 Johnston Crescent (to the north of the site). Area between light pole no. 957684 and 900191. Heading north along the western side of the Crescent.





Johnston Crescent. Area adjacent to 6 Johnston Crescent (to the north of the site). Area between light pole no. 957684 and 900191. Heading north along the western side of the Crescent.

13/5/2021



Johnston Crescent. Area adjacent to 6 Johnston Crescent (to the north of the site). Area between light pole no. 957684 and 900191. Heading north along the western side of the Crescent.






Johnston Crescent. Area adjacent to 6 Johnston Crescent (to the north of the site). Area between light pole no. 957684 and 900191. Heading north along the western side of the Crescent.

13/5/2021 PRO\_0290.jpg

Johnston Crescent. Area adjacent to 6 Johnston Crescent (to the north of the site). Light pole no. 900191. Heading north along the western side of the Crescent.



Johnston Crescent. Area adjacent to 6 Johnston Crescent (to the north of the site). Light pole no. 900191. Heading north along the western side of the Crescent. Chipped kerb.

13/5/2021



Johnston Crescent. Area adjacent to 6 Johnston Crescent (to the north of the site). Light pole no. 900191. Heading north along the western side of the Crescent.





Johnston Crescent. Area adjacent to 6 Johnston Crescent (to the north of the site). Light pole no. 900191. Heading north along the western side of the Crescent.




Johnston Crescent. Area adjacent to 6 Johnston Crescent (to the north of the site). Heading north along the western side of the Crescent approaching the crossover to 4 Johnston Crescent.



Johnston Crescent. Area adjacent to 6 Johnston Crescent (to the north of the site). Heading north along the western side of the Crescent approaching the crossover to 4 Johnston Crescent.



Johnston Crescent. Area adjacent to 6 Johnston Crescent (to the north of the site). Heading north along the western side of the Crescent approaching the crossover to 4 Johnston Crescent.



Johnston Crescent. Area adjacent to 6 Johnston Crescent (to the north of the site). Heading north along the western side of the Crescent approaching the crossover to 4 Johnston Crescent.

13/5/2021



Johnston Crescent. Area adjacent to 6 Johnston Crescent (to the north of the site). Heading north along the western side of the Crescent approaching the crossover to 4 Johnston Crescent. Street sign.



Johnston Crescent. Area adjacent to 6 Johnston Crescent (to the north of the site). Heading north along the western side of the Crescent approaching the crossover to 4 Johnston Crescent. Lids to the service pits in the road paving.



Johnston Crescent. Area adjacent to 6 Johnston Crescent (to the north of the site). Heading north along the western side of the Crescent approaching the crossover to 4 Johnston Crescent. Lids to the service pits in the road paving.





Johnston Crescent. Area adjacent to 6 Johnston Crescent (to the north of the site). Heading north along the western side of the Crescent approaching the crossover to 4 Johnston Crescent.



Johnston Crescent. Area adjacent to 6 Johnston Crescent (to the north of the site). Heading north along the western side of the Crescent approaching the crossover to 4 Johnston Crescent.



Johnston Crescent. Area adjacent to 6 Johnston Crescent (to the north of the site). Heading north along the western side of the Crescent approaching the crossover to 4 Johnston Crescent.



Johnston Crescent. Area adjacent to 6 Johnston Crescent (to the north of the site). Heading north along the western side of the Crescent approaching the crossover to 4 Johnston Crescent.







Johnston Crescent. Area adjacent to 4 Johnston Crescent (to the north of the site). Heading north along the western side of the Crescent.



Johnston Crescent. Area adjacent to 4 Johnston Crescent (to the north of the site). Heading north along the western side of the Crescent.




Johnston Crescent. Area adjacent to 6 Johnston Crescent (to the north of the site). Heading south along the eastern side of the Crescent. Area approaching light pole ID 900191.



Johnston Crescent. Area adjacent to 6 Johnston Crescent (to the north of the site). Heading south along the eastern side of the Crescent. Area approaching light pole ID 900191.



Johnston Crescent. Area adjacent to 6 Johnston Crescent (to the north of the site). Heading south along the eastern side of the Crescent. Area approaching light pole ID 900191.





Johnston Crescent. Area adjacent to 6 Johnston Crescent (to the north of the site). Heading south along the eastern side of the Crescent. Area approaching light pole ID 900191.



Johnston Crescent. Area adjacent to 6 Johnston Crescent (to the north of the site). Heading south along the eastern side of the Crescent. Light pole ID 900191.



Johnston Crescent. Area adjacent to 6 Johnston Crescent (to the north of the site). Heading south along the eastern side of the Crescent. Area between light pole ID 900191 and 957684.



Johnston Crescent. Area adjacent to 6 Johnston Crescent (to the north of the site). Heading south along the eastern side of the Crescent. Area between light pole ID 900191 and 957684.

PRO\_0317.jpg



Johnston Crescent. Area adjacent to 6 Johnston Crescent (to the north of the site). Heading south along the eastern side of the Crescent. Area between light pole ID 900191 and 957684.





Johnston Crescent. Area adjacent to 6 Johnston Crescent (to the north of the site). Heading south along the eastern side of the Crescent. Area between light pole ID 900191 and 957684.





Johnston Crescent. Area adjacent to 6 Johnston Crescent (to the north of the site). Heading south along the eastern side of the Crescent. Area between light pole ID 900191 and 957684.





Johnston Crescent. Area adjacent to 6 Johnston Crescent (to the north of the site). Heading south along the eastern side of the Crescent. Area between light pole ID 900191 and 957684.



Johnston Crescent. Area adjacent to 6 Johnston Crescent (to the north of the site). Heading south along the eastern side of the Crescent. Area between light pole ID 900191 and 957684.



Johnston Crescent. Area adjacent to 6 Johnston Crescent (to the north of the site). Heading south along the eastern side of the Crescent. Area between light pole ID 900191 and 957684.





Johnston Crescent. Area adjacent to 6 Johnston Crescent (to the north of the site). Heading south along the eastern side of the Crescent. Area of light pole ID 957684.





Johnston Crescent. Area adjacent to 6 Johnston Crescent (to the north of the site). Heading south along the eastern side of the Crescent. Area between light pole ID 957684 and 957685. Extent of the footpath.



PRO\_0331.jpg



Johnston Crescent. Area adjacent to 6 Johnston Crescent (to the north of the site). Heading south along the eastern side of the Crescent. Area between light pole ID 957684 and 957685. Extent of the footpath.



Johnston Crescent. Area adjacent to 6 Johnston Crescent (to the north of the site). Heading south along the eastern side of the Crescent. Area between light pole ID 957684 and 957685.



Johnston Crescent. Area adjacent to 6 Johnston Crescent (to the north of the site). Heading south along the eastern side of the Crescent. Area between light pole ID 957684 and 957685.





Johnston Crescent. Area adjacent to 6 Johnston Crescent (to the north of the site). Heading south along the eastern side of the Crescent. Area between light pole ID 957684 and 957685.





13/5/2021

Johnston Crescent. Area adjacent to 6 Johnston Crescent (to the north of the site). Heading south along the eastern side of the Crescent. Area between light pole ID 957684 and 957685.



Johnston Crescent. Area adjacent to 6 Johnston Crescent (to the north of the site). Heading south along the eastern side of the Crescent. Area between light pole ID 957684 and 957685.



Johnston Crescent. Area adjacent to 6 Johnston Crescent (to the north of the site). Heading south along the eastern side of the Crescent. Area between light pole ID

957684 and 957685.



PRO\_0340.jpg

Johnston Crescent. Area adjacent to 6 Johnston Crescent (to the north of the site). Heading south along the eastern side of the Crescent. Area between light pole ID 957684 and 957685.



Johnston Crescent. Area adjacent to 6 Johnston Crescent (to the north of the site). Heading south along the eastern side of the Crescent. Area between light pole ID 957684 and 957685.



Johnston Crescent. Area adjacent to 6 Johnston Crescent (to the north of the site). Heading south along the eastern side of the Crescent. Area of light pole ID 957685.

PRO\_0343.jpg



Johnston Crescent. Area adjacent to 6 Johnston Crescent (to the north of the site). Heading south along the eastern side of the Crescent. Area between light pole ID 957686 and 957687.





Johnston Crescent. Area adjacent to 6 Johnston Crescent (to the north of the site). Heading south along the eastern side of the Crescent. Area between light pole ID 957686 and 957687.





Johnston Crescent. Area adjacent to 6 Johnston Crescent (to the north of the site). Heading south along the eastern side of the Crescent. Area between light pole ID 957686 and 957687.





13/5/2021

Johnston Crescent. Area adjacent to 6 Johnston Crescent (to the north of the site). Heading south along the eastern side of the Crescent. Area between light pole ID 957686 and 957687.



Johnston Crescent. Area adjacent to 6 Johnston Crescent (to the north of the site). Heading south along the eastern side of the Crescent. Area between light pole ID 957686 and 957687.



Johnston Crescent. Area adjacent to 6 Johnston Crescent (to the north of the site). Heading south along the eastern side of the Crescent. Area between light pole ID 957686 and 957687.





Johnston Crescent. Area adjacent to 6 Johnston Crescent (to the north of the site). Heading south along the eastern side of the Crescent. Area between light pole ID 957686 and 957687.





Johnston Crescent. Area adjacent to 6 Johnston Crescent (to the north of the site). Heading south along the eastern side of the Crescent. Area between light pole ID 957686 and 957687. Lids to the services pits in the footpath.



Johnston Crescent. Area adjacent to 6 Johnston Crescent (to the north of the site). Heading south along the eastern side of the Crescent. Area between light pole ID 957686 and 957687. Storm water drain.




Johnston Crescent. Area adjacent to 6 Johnston Crescent (to the north of the site). Heading south along the eastern side of the Crescent. Area between light pole ID 957686 and 957687. Storm water drain. Cracked gutter.



Johnston Crescent. Area adjacent to 6 Johnston Crescent (to the north of the site). Heading south along the eastern side of the Crescent. Light pole ID 957686.



Johnston Crescent. Area adjacent to the site of the Horsley Logistics Park. Heading south along the eastern side of the Crescent. Area between light pole ID 957686 and 957687. Bend in the road.



Johnston Crescent. Area adjacent to the site of the Horsley Logistics Park. Heading south along the eastern side of the Crescent. Area between light pole ID 957686 and 957687. Bend in the road.




Johnston Crescent. Area adjacent to the site of the Horsley Logistics Park. Heading south along the eastern side of the Crescent. Area between light pole ID 957686 and 957687. Bend in the road.



Johnston Crescent. Area adjacent to the site of the Horsley Logistics Park. Heading east along the northern side of the Crescent. Area between light pole ID 957686 and 957687. Bend in the road.



Johnston Crescent. Area adjacent to the site of the Horsley Logistics Park. Heading east along the northern side of the Crescent. Area between light pole ID 957686 and 957687. Bend in the road.



Johnston Crescent. Area adjacent to the site of the Horsley Logistics Park. Heading east along the northern side of the Crescent. Area between light pole ID 957686 and 957687. Bend in the road.



Johnston Crescent. Area adjacent to the site of the Horsley Logistics Park. Heading east along the northern side of the Crescent. Area between light pole ID 957686 and 957687. Bend in the road.





Johnston Crescent. Area adjacent to the site of the Horsley Logistics Park. Heading east along the northern side of the Crescent. Area between light pole ID 957686 and 957687.



Johnston Crescent. Area adjacent to the site of the Horsley Logistics Park. Heading east along the northern side of the Crescent. Area between light pole ID 957686 and 957687.



Johnston Crescent. Area adjacent to the site of the Horsley Logistics Park. Heading east along the northern side of the Crescent. Area between light pole ID 957686 and 957687.



Johnston Crescent. Area adjacent to the site of the Horsley Logistics Park. Heading east along the northern side of the Crescent. Area between light pole ID 957686 and 957687.



Johnston Crescent. Area adjacent to the site of the Horsley Logistics Park. Heading east along the northern side of the Crescent. Area between light pole ID 957686 and 957687.



Johnston Crescent. Area adjacent to the site of the Horsley Logistics Park. Heading east along the northern side of the Crescent. Area between light pole ID 957686 and 957687.



Johnston Crescent. Area adjacent to the site of the Horsley Logistics Park. Heading east along the northern side of the Crescent. Area between light pole ID 957686 and 957687.



PRO\_0374.jpg

Johnston Crescent. Area adjacent to the site of the Horsley Logistics Park. Heading east along the northern side of the Crescent. Area between light pole ID 957686 and 957687.



Johnston Crescent. Area adjacent to the site of the Horsley Logistics Park. Heading east along the northern side of the Crescent. Area between light pole ID 957686 and 957687.





Johnston Crescent. Area adjacent to the site of the Horsley Logistics Park. Heading east along the northern side of the Crescent. Area between light pole ID 957686 and 957687.



13/5/2021

Johnston Crescent. Area adjacent to the site of the Horsley Logistics Park. Heading east along the northern side of the Crescent. Area between light pole ID 957686 and 957687.



Johnston Crescent. Area adjacent to the site of the Horsley Logistics Park. Heading east along the northern side of the Crescent. Light pole ID 957687.



Johnston Crescent. Area adjacent to the site of the Horsley Logistics Park. Heading east along the northern side of the Crescent. Area between light pole ID 957687 and 957688.



Johnston Crescent. Area adjacent to the site of the Horsley Logistics Park. Heading east along the northern side of the Crescent. Area between light pole ID 957687 and 957688. Lids to the NBN services pit.



Johnston Crescent. Area adjacent to the site of the Horsley Logistics Park. Heading east along the northern side of the Crescent. Area between light pole ID 957687 and 957688.



Johnston Crescent. Area adjacent to the site of the Horsley Logistics Park. Heading east along the northern side of the Crescent. Area between light pole ID 957687 and 957688.



Johnston Crescent. Area adjacent to the site of the Horsley Logistics Park. Heading east along the northern side of the Crescent. Area between light pole ID 957687 and 957688.



Johnston Crescent. Area adjacent to the site of the Horsley Logistics Park. Heading east along the northern side of the Crescent. Area between light pole ID 957687 and 957688.

PRo\_0355.jpg

Johnston Crescent. Area adjacent to the site of the Horsley Logistics Park. Heading east along the northern side of the Crescent. Area between light pole ID 957687 and 957688.



PRO\_0387.jpg



Johnston Crescent. Area adjacent to the site of the Horsley Logistics Park. Heading east along the northern side of the Crescent. Area between light pole ID 957687 and 957688.



PRO\_0388.jpg

Johnston Crescent. Area adjacent to the site of the Horsley Logistics Park. Heading east along the northern side of the Crescent. Area between light pole ID 957687 and 957688.



Johnston Crescent. Area adjacent to the site of the Horsley Logistics Park. Heading east along the northern side of the Crescent. Area between light pole ID 957687 and 957688.



PRO\_0390.jpg





Johnston Crescent. Area adjacent to the site of the Horsley Logistics Park. Heading east along the northern side of the Crescent. Area between light pole ID 957687 and 957688.



Johnston Crescent. Area adjacent to the site of the Horsley Logistics Park. Heading east along the northern side of the Crescent. Area between light pole ID 957687 and 957688. Active construction site on the northern side of the road.



Johnston Crescent. Area adjacent to the site of the Horsley Logistics Park. Heading east along the northern side of the Crescent. Area between light pole ID 957687 and 957688. Active construction site on the northern side of the road.







Johnston Crescent. Area adjacent to the site of the Horsley Logistics Park. Heading east along the northern side of the Crescent. Area between light pole ID 957687 and

957688.



PRO\_0396.jpg



Johnston Crescent. Area adjacent to the site of the Horsley Logistics Park. Heading east along the northern side of the Crescent. Area between light pole ID 957687 and 957688. Storm water drain.



PRO\_0398.jpg

Johnston Crescent. Area adjacent to the site of the Horsley Logistics Park. Heading east along the northern side of the Crescent. Area between light pole ID 957687 and 957688.



Johnston Crescent. Area adjacent to the site of the Horsley Logistics Park. Heading east along the northern side of the Crescent. Area between light pole ID 957687 and 957688.

13/5/2021



PRO\_0400.jpg



Johnston Crescent. Area adjacent to the site of the Horsley Logistics Park. Heading east along the northern side of the Crescent. Area between light pole ID 957687 and 957688.



Johnston Crescent. Area adjacent to the site of the Horsley Logistics Park. Heading east along the northern side of the Crescent. Light pole ID 957688.



Johnston Crescent. Area adjacent to the site of the Horsley Logistics Park. Heading east along the northern side of the Crescent. Area between light pole ID 957688 and 957689.



Johnston Crescent. Area adjacent to the site of the Horsley Logistics Park. Heading east along the northern side of the Crescent. Area between light pole ID 957688 and 957689. Area of the crossover to the site.



Johnston Crescent. Area adjacent to the site of the Horsley Logistics Park. Heading east along the northern side of the Crescent. Area between light pole ID 957688 and 957689. Area of the crossover to the site.



PRO\_0406.jpg

Johnston Crescent. Area adjacent to the site of the Horsley Logistics Park. Heading east along the northern side of the Crescent. Area between light pole ID 957688 and 957689. Area of the crossover to the site.

13/5/2021

PRO\_0407.jpg







Johnston Crescent. Area adjacent to the site of the Horsley Logistics Park. Heading east along the northern side of the Crescent. Area between light pole ID 957688 and 957689.



PRO\_0410.jpg

13/5/2021



Johnston Crescent. Area adjacent to the site of the Horsley Logistics Park. Heading east along the northern side of the Crescent. Area between light pole ID 957688 and 957689. Street sign.





Johnston Crescent. Area adjacent to the site of the Horsley Logistics Park. Heading east along the northern side of the Crescent. Area between light pole ID 957688 and 957689.





13/5/2021

Johnston Crescent. Area adjacent to the site of the Horsley Logistics Park. Heading east along the northern side of the Crescent. Area between light pole ID 957688 and 957689.



PRO\_0416.jpg











Johnston Crescent. Area adjacent to the site of the Horsley Logistics Park. Heading east along the northern side of the Crescent. Area between light pole ID 957688 and 957689.

13/5/2021





Johnston Crescent. Area adjacent to the site of the Horsley Logistics Park. Heading east along the northern side of the Crescent. Area between light pole ID 957688 and 957689.





13/5/2021

Johnston Crescent. Area adjacent to the site of the Horsley Logistics Park. Heading east along the northern side of the Crescent. Area between light pole ID 957688 and 957689.







Johnston Crescent. Area adjacent to the site of the Horsley Logistics Park. Heading east along the northern side of the Crescent. Area between light pole ID 957688 and 957689.

13/5/2021



PRO\_0426.jpg

Johnston Crescent. Area adjacent to the site of the Horsley Logistics Park. Heading east along the northern side of the Crescent. Area between light pole ID 957688 and 957689. Storm water drain. Slight crack in the concrete surround / shelf.



Johnston Crescent. Area adjacent to the site of the Horsley Logistics Park. Heading east along the northern side of the Crescent. Area between light pole ID 957688 and 957689.




Johnston Crescent. Area adjacent to the site of the Horsley Logistics Park. Heading east along the northern side of the Crescent. Area between light pole ID 957688 and 957689.

233



Johnston Crescent. Area adjacent to the site of the Horsley Logistics Park. Heading east along the northern side of the Crescent. Area between light pole ID 957688 and 957689.



Johnston Crescent. Area adjacent to the site of the Horsley Logistics Park. Heading east along the northern side of the Crescent. Area between light pole ID 957688 and 957689.

13/5/2021



Johnston Crescent. Area adjacent to the site of the Horsley Logistics Park. Heading east along the northern side of the Crescent. Area between light pole ID 957688 and 957689.



Johnston Crescent. Area adjacent to the site of the Horsley Logistics Park. Heading east along the northern side of the Crescent. Light pole ID 957689.



Johnston Crescent. Area adjacent to the site of the Horsley Logistics Park. Heading east along the northern side of the Crescent. Area between light pole ID 957689 and 957690. Street sign.





Johnston Crescent. Area adjacent to the site of the Horsley Logistics Park. Heading east along the northern side of the Crescent. Area between light pole ID 957689 and 957690. Cracked gutter.



Johnston Crescent. Area adjacent to the site of the Horsley Logistics Park. Heading east along the northern side of the Crescent. Area between light pole ID 957689 and 957690. Lids to the NBN services pit.





Johnston Crescent. Area adjacent to the site of the Horsley Logistics Park. Heading east along the northern side of the Crescent. Area between light pole ID 957689 and 957690.





Johnston Crescent. Area adjacent to the site of the Horsley Logistics Park. Heading east along the northern side of the Crescent. Area between light pole ID 957689 and 957690.



PRO\_0440.jpg

Johnston Crescent. Area adjacent to the site of the Horsley Logistics Park. Heading east along the northern side of the Crescent. Area between light pole ID 957689 and 957690.



PRO\_0441.jpg


Johnston Crescent. Area adjacent to the site of the Horsley Logistics Park. Heading east along the northern side of the Crescent. Area between light pole ID 957689 and 957690.



PRO\_0442.jpg



Johnston Crescent. Area adjacent to the site of the Horsley Logistics Park. Heading east along the northern side of the Crescent. Area between light pole ID 957689 and 957690.





Johnston Crescent. Area adjacent to the site of the Horsley Logistics Park. Heading east along the northern side of the Crescent. Area between light pole ID 957689 and 957690.





Johnston Crescent. Area adjacent to the site of the Horsley Logistics Park. Heading east along the northern side of the Crescent. Area between light pole ID 957689 and 957690.



13/5/2021

Johnston Crescent. Area adjacent to the site of the Horsley Logistics Park. Heading east along the northern side of the Crescent. Area between light pole ID 957689 and 957690.



PRO\_0448.jpg



Johnston Crescent. Area adjacent to the site of the Horsley Logistics Park. Heading east along the northern side of the Crescent. Area between light pole ID 957689 and 957690.







Johnston Crescent. Area adjacent to the site of the Horsley Logistics Park. Heading east along the northern side of the Crescent. Area between light pole ID 957689 and 957690. Bend in the road.




Johnston Crescent. Area adjacent to the site of the Horsley Logistics Park. Heading east along the northern side of the Crescent. Area between light pole ID 957689 and 957690. Bend in the road.



Johnston Crescent. Area adjacent to the site of the Horsley Logistics Park. Heading east along the northern side of the Crescent. Area between light pole ID 957689 and 957690. Bend in the road.



Johnston Crescent. Area adjacent to the site of the Horsley Logistics Park. Eastern end of the road. Heading north along the western side of the Crescent. Area between light pole ID 957689 and 957690. Bend in the road.



Johnston Crescent. Area adjacent to the site of the Horsley Logistics Park. Eastern end of the road. Heading north along the western side of the Crescent. Area between light pole ID 957689 and 957690. Bend in the road.



Johnston Crescent. Area adjacent to the site of the Horsley Logistics Park. Eastern end of the road. Heading north along the western side of the Crescent. Area between light pole ID 957689 and 957690. Bend in the road.



Johnston Crescent. Area adjacent to the site of the Horsley Logistics Park. Eastern end of the road. Heading north along the western side of the Crescent. Area between light pole ID 957689 and 957690. Bend in the road.



Johnston Crescent. Area adjacent to the site of the Horsley Logistics Park. Eastern end of the road. Heading north along the western side of the Crescent. Light pole ID 957690. Bend in the road.



Johnston Crescent. Area adjacent to the site of the Horsley Logistics Park. Eastern end of the road. Heading north along the western side of the Crescent. Area between light pole ID 957690 and 957691. Bend in the road.



Johnston Crescent. Area adjacent to the site of the Horsley Logistics Park. Eastern end of the road. Heading north along the western side of the Crescent. Area between light pole ID 957690 and 957691. Area of the turning circle.



Johnston Crescent. Area adjacent to the site of the Horsley Logistics Park. Eastern end of the road. Heading north along the western side of the Crescent. Area between light pole ID 957690 and 957691. Area of the turning circle. Storm water drain.



Johnston Crescent. Area adjacent to the site of the Horsley Logistics Park. Eastern end of the road. Heading north along the western side of the Crescent. Area between light pole ID 957690 and 957691. Area of the turning circle. Extent of the footpath.



13/5/2021

Johnston Crescent. Area adjacent to the site of the Horsley Logistics Park. Eastern end of the road. Heading north along the western side of the Crescent. Area between light pole ID 957690 and 957691. Area of the turning circle.



Johnston Crescent. Area adjacent to the site of the Horsley Logistics Park. Eastern end of the road. Area between light pole ID 957690 and 957691. Area of the turning circle. Heading clockwise around the turning circle.



Johnston Crescent. Area adjacent to the site of the Horsley Logistics Park. Eastern end of the road. Area between light pole ID 957690 and 957691. Area of the turning circle. Heading clockwise around the turning circle.

13/5/2021

PRO\_0466.jpg





Johnston Crescent. Area adjacent to the site of the Horsley Logistics Park. Eastern end of the road. Area between light pole ID 957690 and 957691. Area of the turning circle. Heading clockwise around the turning circle.



PRO\_0468.jpg

Johnston Crescent. Area adjacent to the site of the Horsley Logistics Park. Eastern end of the road. Area between light pole ID 957690 and 957691. Area of the turning circle. Heading clockwise around the turning circle.



Johnston Crescent. Area adjacent to the site of the Horsley Logistics Park. Eastern end of the road. Area between light pole ID 957690 and 957691. Area of the turning circle. Heading clockwise around the turning circle.



Johnston Crescent. Area adjacent to the site of the Horsley Logistics Park. Eastern end of the road. Area between light pole ID 957690 and 957691. Area of the turning circle. Heading clockwise around the turning circle.

21118



Johnston Crescent. Area adjacent to the site of the Horsley Logistics Park. Eastern end of the road. Area between light pole ID 957690 and 957691. Area of the turning circle. Heading clockwise around the turning circle.



Johnston Crescent. Area adjacent to the site of the Horsley Logistics Park. Eastern end of the road. Area between light pole ID 957690 and 957691. Area of the turning circle. Heading clockwise around the turning circle.



Johnston Crescent. Area adjacent to the site of the Horsley Logistics Park. Eastern end of the road. Area between light pole ID 957690 and 957691. Area of the turning circle. Heading clockwise around the turning circle.



Johnston Crescent. Area adjacent to the site of the Horsley Logistics Park. Eastern end of the road. Area between light pole ID 957690 and 957691. Area of the turning circle. Heading clockwise around the turning circle.



Johnston Crescent. Area adjacent to the site of the Horsley Logistics Park. Eastern end of the road. Area between light pole ID 957690 and 957691. Area of the turning circle. Heading clockwise around the turning circle.







Johnston Crescent. Area adjacent to the site of the Horsley Logistics Park. Eastern end of the road. Area between light pole ID 957690 and 957691. Area of the turning circle. Heading clockwise around the turning circle.



PRO\_0477.jpg

13/5/2021



Johnston Crescent. Area adjacent to the site of the Horsley Logistics Park. Eastern end of the road. Area between light pole ID 957690 and 957691. Area of the turning circle. Heading clockwise around the turning circle.



Johnston Crescent. Area adjacent to the site of the Horsley Logistics Park. Eastern end of the road. Area between light pole ID 957690 and 957691. Area of the turning circle. Heading clockwise around the turning circle.





Johnston Crescent. Area adjacent to the site of the Horsley Logistics Park. Eastern end of the road. Area between light pole ID 957690 and 957691. Area of the turning circle. Heading clockwise around the turning circle.



Johnston Crescent. Area adjacent to the site of the Horsley Logistics Park. Eastern end of the road. Area of light pole ID 957691. Area of the turning circle. Heading clockwise around the turning circle.



Johnston Crescent. Area adjacent to the site of the Horsley Logistics Park. Eastern end of the road. Area of light pole ID 957691. Area of the turning circle. Heading clockwise around the turning circle.