



# Ishikawa by Car

Majestic landscapes, rustic villages, historic temples and hot springs abound in this lesser-known, yet impossibly beautiful corner of Japan.

Often missed off tourist itineraries in favour of bustling Tokyo and historic Kyoto, Ishikawa remains relatively untouched, but is a place of countless delights.

Explore the region with a rental car and wind your way around the sides of mountains - stopping off for hikes, views or hot spring baths - cruise the rugged coastline, or even kick up sand driving along the beach.



#### CONTENTS

Introduction		02	
About Ishikawa Prefecture (			
Noto Peninsula Area	Itinerary	06	
	Scenic Wonders	80	
	<b>Tourist Facilities</b>	12	
	Activities	16	
	<b>Local Specialities</b>	18	
	Toyama	20	
Kaga Onsen Area	Itinerary	22	
	Scenic Wonders	24	
	<b>Tourist Facilities</b>	26	
	Activities	28	
	<b>Local Specialities</b>	30	
	Fukui	32	
	Itinerary	34	
Hakusan Area	Scenic Wonders	36	
	<b>Tourist Facilities</b>	38	
	Activities	40	
	<b>Local Specialities</b>	42	
	Gifu / Nagano	44	
Kanazawa	inazawa Area 4		
Festivals & Events Schedule			
Map of Ishikawa			
Access / Information Guide			



#### Michino-eki 道の駅

Michino-eki (lit. roadside station) is a public facility set up along the main roads all over the country, offering travel information, rest, food, drink, Wi-Fi connection, and on-the-spot sales of local products.

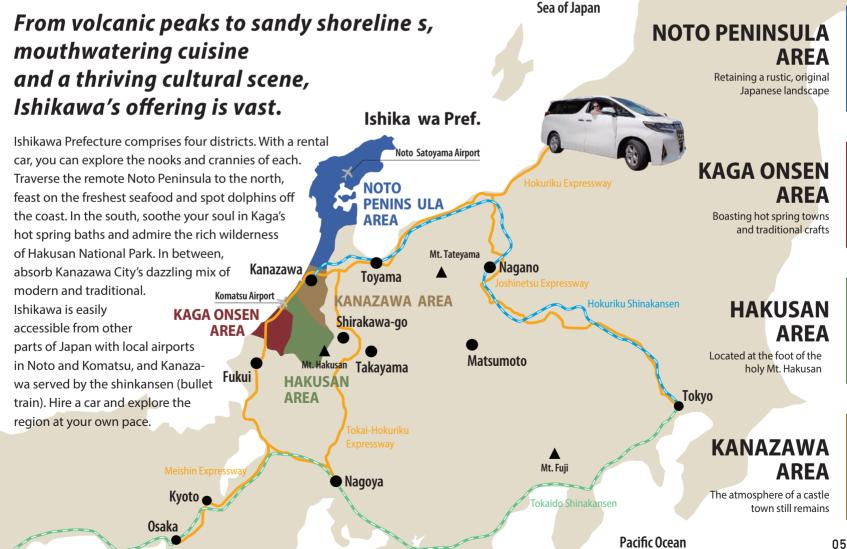
#### MAPCODE

#### What is MAPCODE?

When you drive around sites with no telephone numbers, use MAPCODE to identify the location. We've made a list of MAPCODEs that will be of great help of your road trip. Enter the MAPCODE (9 digit number) of your destination into the GPS navigation, and it will show you the way. \*"マップコード"and "MAPCODE" are registered trademarks of DENSO Corporation.

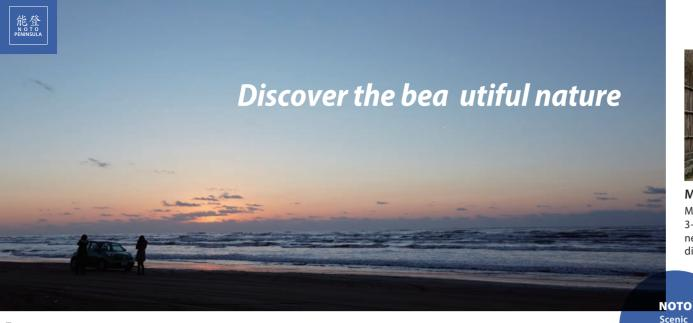
02













Chirihama Beach Driveway [Map:C-4] You can drive a car or ride a bike on this beach, which makes it quite rare in the

beach, which makes it quite rare in the world. In the summer, crowds of people flock to enjoy driving and swimming.

♥ Chirihama-machi, Hakui City

→ 0767-22-1118 (Commerce and Tourism Division, Hakui City)

[Mapcode: 135 000 459\*52]



#### Noto Satoyama Kaido Freeway

This 90-kilometer vehicle-only road connecting Kanazawa and the Noto Pen-

insula is a great driving road along the blue coastline and running through green hills. The Noto Satoyama Kaido Freeway vehicle-only road, traversing the Noto Peninsula north to south, is a great driving route that takes in the blue coastline and green hills. When you find some scenery that you like, stop the car and take a picture.





#### Ganmon Cave [Map:C-3]

A large-scale cave mouth, 6 meters wide, 15 meters high, and 60 meters deep, was formed by coastal erosion. Old pines grow above the cave mouth. There are popular excursion boats that tour around the nearby sites.

**9** Togi-Ushioroshi, Shika-machi, Hakui County **→** 0767-32-1111 [Mapcode: 471 012 826\*63]



#### Masuhogaura Beach [Map:C-3]

This beach is known as sites for small shells. Pink sakura shells are washed up on the beach during winter and are then used in shellwork. The 460-meter-long bench is the best spot for watching the sun setting over the Sea of Japan.

♥ Togi-ryoke-machi, Shika-machi, Hakui County ● 0767-32-1111 [Mapcode: 471 220 469\*00]



#### Magaki no sato [Map:C-2]

Wonders

01

Magaki is a type of fence made from 3-meter-high bamboo trees arranged next to each other with no gap. The two districts of Magaki no sato, Kamiozawa and Ozawa, feature a unique land-

scape in which these bamboo fences are installed around villages to protect the houses from the strong wind blowing in from the Sea of Japan.

♥ Ozawa-machi/ Kamiozawa-machi, Wajima City

**→** 0768-36-2001 [Mapcode: 283 726 644\*33]



#### Kuroshima District / Kadomi-ke Residence [Map:C-2]

From the 17th to 19th centuries, Kuroshima district was home to ship owners and seamen who were engaged in maritime trade in the Sea of Japan. Designated as an Important Preservation District for Groups of Historic townscape with a row of houses characterized by black roof tiles and wooden walls.

One of the many shipping agents based here is the Kadomi family, who made a fortune in the shipping trade. Currently, their former residence and its collections are open to the general public.

[ Kadomi-ke Residence ]

• Ro 94-2, Kuroshima-machi, Monzen-machi, Wajima City • 0768-43-1135

© 9:00 - 17:00 (last admittance 16:30) / Closed : Mondays (Next day when Monday is a public holiday), 12/29 - 1/3 / ■ 320 JPY [Mapcode: 471 703 498\*36]







Shiroyone Senmaida Rice Terraces [Map:D-2] If you drive about 11 kilometers along the route 249 from the center of the city of Wajima, you will arrive at Shiroyone Senmaida Rice Terraces. These rice terraces, which local farmer have cultivated for over 1300 years, are interwoven with the beautiful scenery of Noto and the Sea of Japan in the background entertain the eyes of visitors.

 Shiroyone-machi, Wajima City → 0768-23-1146 (Wajima City Tourism Division) [Mapcode: 552 615 639\*52]



#### Sosogi Coast [Map:D-1]

The spectacular landscape of cliffs stretches for around 2 km. The uniquely shaped rocks are the result of rain and wind erosion. In the harsh winter season, fluffy white cotton-like "Wave Flowers" cover the sea surface, blowing like snow in the seasonal wind.

Machino-machi Sosogi, Wajima City J 0768-32-0408 (Sosogi Tourism Association) [Mapcode: 552 775 001\*28]

The sea is calm along the coastline of the bay that stretches down the east side of the Noto Peninsula. However, the west side of the peninsula is characterized by a rough coastline exposed to the waves of the Sea of Japan. The sea view changes completely at Rokkozaki protruding into the Sea of Japan.

# Check out a dras tically changing sea vi ew



#### Rokkozaki Cape

(The Tip of the Peninsula) [Map:E-1]

Rokkozaki Cape is situated on the tip of the peninsula and has a 130-year-old white-walled lighthouse. Park your car at the "Roadside station Noroshi" and walk up the slope and steps. From here, you can view both the sunrise and sunset.

- ♥ Noroshi-machi, Suzu City
- 0768-82-7776 (Suzu City Tourism and exchange Division) [Mapcode: 913 114 044\*82]

02 Cape, sitting at the northernmost tip of the peninsula. This is unique to Noto



The rough coastline eroded by waves completely changes after Rokkozaki Cape, with a calm landscape of the bay and inlet unfolding. Mitsukejima Island is Noto's symbol, rising 28 meters

up out of the sea. There is a small rock path that takes you close to the island.

- ♥ Horyumachi-Ukai, Suzu City **→** 0768-82-7776 (Suzu City Tourism and Exchange Division) [Mapcode: 329 525 151\*82]

#### Boramachi Yagura Tower [Map:D-2]

Nakai Bay features a calm sea with few waves. Situated by the sea is a tourist monument, indicating that the watchtower was once used for mullet fishing.

♥ Negi/ Nakai/ Uchiura, Anamizu-machi, Housu County **•** 0768-52-3790

[Mapcode: 283 079 422\*00]





#### Tsukumowan Bay [Map:E-2]

This ria coast made up of small and large coves has gentle waves and clear water, with a view of the calming scenery.

- ♥ Noto-cho, Housu County
- **→** 0768-62-8532 (Noto-cho town government) [Mapcode: 329 222 059\*03]





#### Notoiima Aquarium [Map:D-3]

There is so much to see at this aquarium. including a dolphin and sea lion show, sea otter feeding, and a penguin walk. It can get particularly crowded during the summer, with many family visitors.

- ♥ 15-40 Magari-machi, Notojima, Nanao City **J** 0767-84-1271
- 9:00 -17:00 (March 20 November), 9:00 16:30 (December - March 19) / Closed: 12/29 - 12/31 / **1**,890 JPY [Mapcode: 590 523 457\*33]



♥ 125-10, Koda-machi, Notojima, Nanao City **2** 0767-84-1175

9:00 - 17:00 (April to November), 9:00 - 16:30 (December to March ) (Last admission is 30 minutes before.) / Closed: 3rd Tuesdays (3rd Wednesday when Tuesday is a public holiday); 12/29 -1/1; Exhibition Preparation Period, Maintenance period/ 800 JPY [Mapcode: 590 494 148\*03]





#### Noto Shokusai Market (Nanao Fisherman's Wharf) [Map:D-3]

The tourist facilities, comprising a number of restaurants and Noto's specialty shops, also serve as a "Michino-eki."

♥ Ingai 13-1, Fuchu-machi, Nanao City

O 8:30 - 18:00 (1F), 11:00 - 22:00 (2F, varies depends on restaurants) / Closed: Tuesdays (open every day from Jul. - Nov.) /

Free Entry Fee

[Mapcode: 135 776 469\*88]



#### Wakura Onsen [Map:C-3]

This lively hot spring resort in Nanao, the central city of Noto Peninsula, features a number of large ryokans along the coast overlooking the shimmering blue of Nanao Bay.

- ♥ Wakura Onsen, Nanao City
- **→** 0767-62-2221 (Wakura Onsen Soyu)
- © 7:00 21:00 / Closed : 25th of every month (\*When it falls on Sat. and Sun., the next Mon. will be closed.) / **3** 460 JPY [Mapcode: 590 305 250\*77]




NOTO Tourist **Facilities** 01



#### Wakura Onsen Omatsuri Hall [Map:C-3]

This hall highlights the appeal of festival culture. Displayed in the hall is a huge float used in Nanao's biggest festival. Join its festival experience programs on a large projection screen.

- **♀** 2-13, Wakura Town, Nanao City
- **2** 0767-62-4332
- 9:00 17:00 (1F) / Closed: every 2nd and 4th Wednesday, 12/29 -1/1 / 3 800 JPY [Mapcode: 590 305 047\*66]



#### Keta Taisha Shrine [Map:C-4]

Situated on a hill facing the Sea of Japan, this historic Shinto shrine was built 2,100 years ago. It is the oldest shrine on the Noto Peninsula. It features magnificent historic shrine constructions, such as the gate and a worship hall.

- ♥ KU-1 Jikemachi, Hakui City
- **J** 0767-22-0602
- ③ 8:30 16:30 / Closed : Open All Year Round / Free Entry Fee [Mapcode: 135 302 673\*30]





#### Myojoji Temple [Map:C-4]

Founded in 1294, its ten buildings, including the main hall and five-storied pagoda, are designated as National Important Cultural Properties. It also has some beautiful and well-renowned gardens.

- ♥ Yo-1, Takidani-machi, Hakui City **J** 0767-27-1226
- O 8:00 17:00 (April to October), 8:00 16:30 (November to March) / Closed: Open All Year Round / 3 500 JPY. [Mapcode: 135 423 164\*06]

#### Michino-eki

Equipped with rest facilities, these serve as an oasis for drivers, in addition to providing sightseeing information and selling local specialties.



#### Michino-eki Noto Chirihama [Map:C-4] With a focus on food, it offers a

selection of high-quality local ingredients and products.

- ▼ Ta 1-62, Chirihama-machi. Hakui City **9** 0767-22-3891
- 9:00 18:00 (depending on the facility) [Mapcode: 135 152 856]



#### Michino-eki Takamatsu [Map:C-4] Located on the side of the Noto

Satoyama Kaido vehicle-only road.

- ₱ Fu 16-3, Futatsuya, Kahoku City **9** 076-281-2221 O 9:00-18:00 ₹Free Wi-Fi
- [Mapcode: 336 402 879]



#### Michino-eki Wajima [Map:C-2]

There is a tourist information desk and a store selling local specialties.

- **9** 20-1-131, Kawai-machi, Wajima City
- 0768-22-1503
- O 10:00 18:00 ₹ Free Wi-Fi [Mancode: 283 799 242]



#### Wajima Morning Market [Map:C-2]

The morning market is said to have a history dating back over 1000 years and is open almost every day. The high street where the market is held contains shops selling seafood, vegetables, lacquerware, Japanese confectionery, etc. and gets crowded with many shoppers.

♥ Asaichi-dori Ave. Kawai-machi, Wajima City J 0768-22-7653 (Wajima Asaichi Association) O 8:00 - Noon / Closed : 2nd Wednesdays and the 4th Wednesdays every month, 1/1 - 1/3 [Mapcode: 283 828 226\*25]



Wajima Kiriko (Lantern) Art Museum [Map:C-2] From July to September, a vibrant "Kiriko Festival" is held in various places across the Noto Peninsula. Kiriko is a huge lantern that is regarded as Yorishiro, a representative object of a divine spirit. A number of Kiriko, which plays a main part in the festival, are on display at the Wajima Kiriko (Lantern) Art Museum.

**9** Marine-town 6-1, Wajima City **→** 0768-22-7100 O 9:00 - 17:00 / Closed : Open All Year Round / 8 630 JPY [Mapcode: 283 829 248\*00]

Noto is a gold mine for tradition-

Lacquerware, regarded as one of

the best Japanese lacquerwares, in addition to the energetic Kiriko festivals held in various parts of the Noto Peninsula every summer. Why not tour around

the related facilities to explore Japanese traditional techniques, aesthetic sense, and spirituality?

al culture, such as Wajima

Wajima Museum of Urushi (Lacquer) Art [Map:C-2] Japan's only lacquer art museum exhibits artists' works from different eras, including those of Living National Treasures. It demonstrates the depth of lacquer art through its collection from home and abroad, including Wajima lacquer art.

♥ 11, Shijugari, Mitomori-machi, Wajima City **J** 0768-22-9788

9:00 - 17:00 (Last Admittance 16:30) / Closed: December 29-31, Exhibition Preparation Period, Maintenance period / 630 JPY [Mapcode: 283 797 371\*41]





#### Wajima Kobo Nagaya [Map:C-2]

Wajima lacquerware, one of the oldest lacquerwares in Japan, is popular in the country as a luxury item. At Wajima Kobo Nagaya, you can see the manufacturing process of Wajima lacquerware and experience its pattern painting.

♥ 4-66-1, Kawai-machi, Wajima City **9** 0768-23-0011

**O** 9:00 - 18:00 (May to August), 9:00 - 17:00 (September to April) / Closed: Wednesdays (Open on 10th, 25th of every month as well as on the Wednesdays when local markets are in operation.) / 

Free [Mapcode: 283 829 001\*33]

#### Okunoto Salt Farm Village [Map:D-1]

02 Salt-making using a traditional "Agehama-style" technique continues to be performed in this coastal area. You can experience salt-making at Suzu Endenmura and also buy natural salt made using the Agehama-style technique.

**2** 0768-87-2040 9:00 - 17:00 (Last Admittance 16:30) / Closed:

Open All Year Round / 100 JPY [Mapcode: 552 869 001\*52]



#### The Head Temple Sojiji [Map:C-2]

It was founded in 1321 as the head temple of the Soto school of Zen Buddhism. You can admire the imposing temple gate and Buddha Hall among other buildings. Anyone can take part in Zen meditation for around 30 mins at the Zazen Hall (reservations recommended).

♥ KO-1-18 Monzen Monzen-machi, Wajima City **J** 0768-42-0005

③ 8:00 - 17:00 / Closed: Open All Year Round / ⑤ 500 JPY [Mapcode: 283 422 024\*74]



#### Oku-noto Triennale [Map:E-1]

After its start in 2017, the art festival was held in 2021 for the second time in Suzu City, at the Noto Peninsula's northernmost point. It showcased the works of 53 solo artists, duos, and groups of artists from 16 countries and regions, some of which have been on permanent display since the event.

**♀** Suzu City

J 0768-82-7720 (Oku-noto Triennare office) [Mapcode: 329 682 693\*11]

#### Suzu Ware Museum [Map:E-1]

Suzu ware is pottery produced in and around Suzu between the late 12th century and the end of the 15th century. The museum exhibits Suzu ware from different eras.

Explore Japanese aesthe sense and spirituality

 ₱ 1-2-563, Takojima-machi, Suzu City **9** 0768-82-6200

[Mapcode: 329 684 465\*82]

9:00 - 17:00 / Mondays (\*When Mon. falls on Public Holidays, the next day will be closed.) and the day after Public Holidays, 12/29-1/3 330 JPY



#### Noto Satoyama Airport [Map:D-2]

The airport is located in the center of the Noto Peninsula, with two daily flights (two round-trips) to Tokyo International / Haneda Airport. The deck on the third floor has views of the airplanes as well as out to Nanao Bay and Notojima Island in the distance.

♥ 10-11-1, Sue, Mi-machi, Wajima City **J** 0768-26-2000

9 8:30 - 17:30 / Closed : Open all year round [Mapcode: 283 475 067\*52]



# Jump into the nature and culture of Noto

Surrounded by the sea and blessed with nature, Noto offers an abundance of outdoor activities. In addition to plenty of marine leisure, this is the only place in the whole of Japan where you can experience some of the activities on offer, such as traditional salt making at the seaside. A craft experience should also not be missed to satisfy your intellectual curiosity.



#### Wajima Lacquerware Experience

Wajima Lacquerware produced in Wajima City is a luxury lacquerware representative of Japan that features high strength and durability as well as artistic beauty.

Wajima Kobo Nagaya exposes the Wajima Lacquerware production process, in addition to offering its decorative techniques. Chopstick making using the traditional technique is highly recommended. You use a chisel to carve a pattern onto the surface of a chopstick, rub some lacquer into the grooves, and apply gold powder to it. A pattern will then emerge.

[Wajima Kobo Nagaya] [Map:C-2]

- 9 4-66-1, Kawai-machi, Wajima City
- **2** 0768-23-0011

NOTO PENINSULA AREA

9:00 - 18:00 (May to August), 9:00 - 17:00 (September to April) / Closed: Wednesdays (Open on 10th, 25th of every month as well as on the Wednesdays when local markets are in operation.) / 🗉 1,500 JPY ~ [Mapcode: 283 829 001\*33]



#### Salt Making Experience

Okunoto Salt Farm Village; Michino-eki Suzu Enden-Mura is a tourist facility that conducts "Agehama-style" salt making, which dates back over 400 years in Noto, and aims to disseminate its culture. The Agehama-style is a technique used in salt-making. Seawater is spread across an area of sand called a salt field and left to evaporate in the sun. The concentrated seawater is then boiled in a caldron to obtain the salt crystals. This facility allows you to experience a part of this traditional salt making. The salt made with old-fashioned wisdom and techniques contains abundant minerals and has a mild taste.

[Okunoto Salt Farm Village] [Map:D-1]

- **J** 0768-87-2040

O 13:30 - 15:50 / Season: 5/1 - 9/30 / ■ 2,000 JPY [Mapcode: 552 868 029\*06]



#### A goldmine of a beautiful coast and delicious food

Noto is a wonderful area that has the beautiful scenery of Chiri-

hama and Wajima, hot spring towns that represent Noto such as Wakura Onsen and Wajima Onsen, and various events that take place across the Noto Peninsula. The magnificent Noto Kiriko Festival is held in the summer. Noto has kind people, beautiful sea, delicious food, and clean air. Please enjoy your stay in Noto.

PHAN THI HUYNH LIEN From Vietnam and living in Nakanoto-machi.



#### Sailing Experience

Based on the Nanao Bay, which is calm throughout the year, Noto Sailing Adventure organizes and manages activities using yachts. On the sailing experience, you will board the yacht with staff, have a go at handling the sail, and sail through the Noto sea. Passengers will also raise and lower the sail as a member of the crew. If you are lucky, you may see wild dolphins. In addition to sailing, there are sea kayaking and dinghy experiences available.

[Noto Sailing Adventure] [Map:C-3]

- l 21-2, Sode, Nakajima-machi, Nanao City
- 9:00 17:00 / Closed : Tuesdays
- 24 English Spoken

[Mapcode: 590 510 190\*41]



#### **Cvcling Tour**

With a population of around 3,100, Notoiima is a small island, 72 kilometers around, located in the sea off the east side of the Noto Peninsula. While driving is fun, riding a bicycle will help you feel closer to the island's relaxing air.

Notojima Lifestyle Labo offers cycling tours, where a Noto resident guide will take you around the island. A bicycle trip offers you a glimpse into people's ordinary lives. An English guide is also avail-

[NOTO NOTE (Notojima Lifestyle Labo)] [Map:D-3]

- Ni-bu 16, Koda-machi, Notojima, Nanao City
- info@notonote.com

  info@not
- 9:00-12:30 / 13:30-17:00 (3 hours and 30 min.) /
- Season: March November

La English Spoken [Mapcode: 590 465 369\*88]



#### Suzu Ware Experience

Suzu ware is a type of pottery that was produced mainly in Suzu City, Noto from the latter half of the 12th to the end of the 15th centuries. The practice was then subsequently revived in the 1970s. The pottery is produced using local earth that is rich in iron and then baked with no glaze applied. This creates a rough matte texture and a chic gray-black color. In the experience, you will use a potter's wheel and make a shape by hand. With 1 kg of clay, it is possible to create a large plate or two to three small plates or bowls.

[Suzu ware Pottery Center] [Map:E-1]

- ♥ Mi-1-1, Takojima-machi, Suzu City
- **2** 0768-82-3221

9:00 - 17:00 / Closed : Mondays (\*When Mon. falls on Public Holidays, the next day will be closed.), 12/29 - 1/3 **3**.000 JPY

[Mapcode: 329 685 604\*55]



#### **Beaches**

There are beaches everywhere in Noto, including sandy beaches and rocky areas with beautiful scenery. Among the recommended beaches are Masuhogaura, which runs adjacent to a campsite with an auto camping ground and cabins, Marine Park Beach, with its calm waves and a public hot spring nearby. and Mitsuke Beach, from which the Tateyama mountain range can be seen in the distance on a clear, sunny day. All of these beaches have facilities such as changing rooms and showers, so you can just drop by during your drive.

[Masuhogaura beach] [Map:C-3]

♥ I 3-1, Aikami, Shika-machi, Hakui County **→** 0767-42-2125 [Mapcode: 471 220 606\*47]

[Marine Park Beach] [Map:D-3]

- 9 29-2, Sanami-machi, Notojima, Nanao City
- **J** 0767-84-1113 [Mapcode: 590 405 816\*85]

[Mitsuke Beach] [Map:E-2]

- ♥ Ukai, Houdatsu-machi, Suzu City
- **2** 0768-82-7776 [Mapcode: 329 524 037\*41]



Sushi

Among the range of Japanese cuisine that has been registered as UNESCO

Intangible Cultural Heritage, sushi is the most famous around the world. While Ishikawa is famous for its tasty sushi, you will enjoy even more delicious sushi in Noto, where fish and shellfish are landed right there at the port.

> Noto-don bowl As its name suggests,

this dish is served in a bowl and contains different ingredients from Noto. A large bowl of rice comes with a variety of toppings such as seafood or meat. The chopsticks served with the dish are also made in Noto and can be taken home as a

## The food and culture are nurtured by nature's changing seasons

and the bountiful Sea of Japan.

Cold and warm currents intersect off the coast of Noto, making it a rich fishing area inhabited by a variety of fish and shellfish. It is for this reason that seafood from Ishikawa has a reputation for being delightful in Japan. Noto has plenty of delicious ingredients thanks to its thriving fishery and agriculture. Since it is also one of the best sake brewing areas in the country, many restaurants serve locally produced sake. Food culture is not the only thing to have been nurtured by the climate of Noto. Wajima Lacquerware naturally developed as a tool for everyday use by the people in Wajima, Noto. Its design was then gradually improved and it is now

celebrated as Japan's best lacquer-

ware as a form of art craft.



#### Waiima Lacquerware

You will see Wajima Lacquerware shops here and there when walking down the street in Wajima. Wajima lacquerware, a traditional craft representative of Japan, is a masterpiece that can be cherished for life.



Noto's renowned unique gelatos are made using local ingredients and 100% local raw milk. The area is dotted with gelato shops, including those run by a world champion and an authentic Italian gelato



One thing you should try in Noto is the sake. It is made from rice and water from the Noto Peninsula. where the sea and the mountains coexist. Taste a variety of sake from small to large breweries and choose your favorite.



#### Noto-Ushi Beef

The branded Noto Beef comes from cattle raised in the rich nature of Noto and is distinguished by its fine meat and high-quality fat. It is dubbed "hard-to-find beef" due to its low circulation volume and the fact that it can only be eaten in Ishikawa.







AROUND NOTO PENINSULA





#### 1 Tonami Tulip Fair

The city park has seasonal flowers to enjoy, particularly tulips from Tonami City. The Tonami Tulip Fair is held here from late April to early May every year. It is the biggest flower festival in Japan and showcases three million tulips.

**9** 100-1 Nakamura, Nanto City, Toyama **→** 0763-33-7716 [Tonami Tulip Gallery] [Mapcode: 122 505 380\*60]



make perfect dr

other sightseeing

160 and 415 run from Nanao City, Ishikawa mi and Amaharashi Beaches in Toyama named Noto Tateyama Seaside Line, they iving routes along the coast. There are also places to visit in Toyama Prefecture.

okuriku Expressway

Kurobe Gorge Railway 里部峡谷鉄道

Tateyama Kurobe Alpine Route

立山黒部アルペンルート



#### 5 Tateyama Kurobe Alpine Route

This mountain sightseeing route takes you through a majestic mountain land-scape via a cable car, ropeway, trolleybus, and other forms of transport. The period from spring to early summer sees the huge Snow Walls appear.

 ¶ 11 Kokuyurin, Bunasakasoto, Ashikuraji, Tateyama-machi, Nakaniikawa County, Toyama № 076-432-2819 [Mapcode: 889 278 109\*28]



#### 2 Gokayama

The two Gassho-style villages of Ainokura and Suganuma lie in the Gokayama area, surrounded by steep mountains. Together with Sirakawa-go, they are listed as UNESCO World Heritage Sites. The scenery is like a beautiful fairy tale scene and touches your heart.

[Ainokura] Ainokura, Nanto city, Toyama
7 0763-66-2123 [Mapcode: 549 622 678\*00]

[Suganuma] Suganuma, Nanto city, Toyama 0763-66-2468 [Mapcode: 549 556 112\*33]



A sculptor was invited from Kyoto to reconstruct Zuisen-ji Temple, which was destroyed by fire in 1763. He handed down his techniques to local carpenters. Take your time to appreciate the magnificent sculptures contained within the temple building.

**9** 3050 Inami, Nanto City, Toyama → 0763-82-0004 [Mapcode: 122 207 570\*44]



#### Mitsui Outlet Park Hokuriku Oyabe

Offering a wide range of items from favored domestic and foreign fashion brands, famous sportswear brands, and gourmet foods, the indoor mall always beats the weather, even when it rains or snows. In addition to shopping, families enjoy a 50 m-high Ferris wheel on-site.

♥ 972-1 Nishinakano, Oyabe City, Toyama ✔ 0120-355-231 [Mapcode: 122 676 302\*07]



#### **6** Kurobe Gorge

A railroad cuts through Kurobe Gorge through the hidden scenic spot. The great journey through nature takes 1 hour and 20 minutes one way. Every season brings different stunning views to enjoy; fresh green in the spring, clear streams in the summer, and red leaves in the fall.

♥ 11 Kurobekyokokuguchi, Kurobe City, Toyama → 0765-62-1011 [Mapcode: 220 235 410\*60] **KAGA ONSEN** 

Find peace and rejuvenation in Kaga's bubbling hot springs and rustic scenery.

Submerge in natural mineral waters inside ancient bathhouses and feel your troubles melt away. Outside, explore the bewitching hot spring villages of the Kaga region. Here, the atmospheric temples and shrines perfectly blend natural and architectural beauty. Take a wander around their traditional wooden buildings, along their moss-clad paths and through the verdant woodland. Spot hints of Kaga's time-honoured art forms - Kutani Ware and Yamanaka Lacquerware - in the tableware at cafes or on the tiled bathhouse walls. These traditional crafts are still practised today and you can try them yourself at an open workshop. Seaside Park With a car, you can meander from village to village 安宝海浜公園 stopping for a stroll (and a bath) and absorb the Ataka-no-seki 💿 Barrier Ruins magical ambiance of each. In between, marvel at the unique Japanese landscape: an old folk Komatsu Airport

Kaga Fruit Land

大聖寺川 5

Kutaniyaki Art Museum

Kanazu

金津LC

Maruoka

加智フル

Daishoji River

Kurosaki Beach

Awara Onsen あわら温泉

**Fukui Prefecture** 

Sakai さかい

X

黒崎海水浴場

house here, a cedar forest there. Katayamazu 片山津LC Kibagata Park **Hashitate District** Kasa no misaki Cape 4

mokume

305 Katayamazu Onsen Machi Cafe

> Natadera 10 Temple Yamashiro Onsen Kutaniyaki Kiln Museum

Hokuriku

Expressway

北陸自動車道

/amanaka Urushi-za Yamanaka Onsen 山中温泉

7 Kakusenkei Gorge

Yamanaka Onsen Yukemuri Kenko-Mura 山中温泉ゆけむり健康村 大根布JCT

内灘I.C

白尾IC

Machinada Sunset Park
内灘サンセットパーク

Shirayama-Hime Shrine

Ikko-Ikki no sato

Hakusanroku

Shirayama-San しらやまさん

Sea of Japan

Kanazawa Nishi 金沢西I.C

めぐみ白山

Tatsunokuchi Onsen

Matto Seaside Park

Aeon mall Shinkomatsu

Komatsu Kibagata

Motorcar Museum of Japan

12 Yunokuni no Mori

Kaga

Onsen-kyo

加賀伝統工芸村 ゆのくにの森

(Traditional Handicrafts Village)

日本自動車博物館

Awazu Onsen

イオンモール新小松

Mikawa

Kanazawa **ITINERARY** 

### Day 1

#### Momatsu Airport

Route 360 - Route 20 - Route 39 14 min / 9.8km

Kurikara Genpei no sato

#### 2 Katayamazu Onsen Machi Cafe

Route 148

#### Hashitate District

4 min / 1.3km

#### 4 Kasa no misaki Cape

11 min / 6.1km

#### 5 Daishoji Riverside

Route 19 - Route 305 6 min / 1.8km

#### 6 Kutaniyaki Art Museum

Route 305 - Route 142 - Route 39 - Route 364

#### 7 Kakusenkei Gorge

**↓** Route 39 4 min / 950m

8 Yamanaka Onsen (Stay Overnight)

#### Day 2

#### Yamanaka Onsen

Route 39 - Route 11 12 min / 5.7km

#### 9 Yamashiro Onsen Ko-soyu

#### **Public Bathhouse**

Route 11 - Route 151 3 min / 0.9km

#### 10 Kutaniyaki Kiin Museum

#### Matadera Temple

Route 11 - Route 43 2 min / 1.3km

#### 12 Yunokuni no Mori

(Traditional Handicrafts Village)

#### Route 11 - Route 156 8 min / 4.3km

B Kibagata Park

#### Route 360 14 min / 8.7km

Momatsu Airport

22

Toiinbo Cliffs

東尋坊







#### Yamanaka Onsen [Map:B-6]

With its 1,300-year history, this is one of the hot spring towns that represent Ishikawa. The Daishoji River flows through the beautiful valley to the town. Its seasonal attractions include cherry blossoms and autumn leaves.

 Re-1, Yunode-machi, Yamanaka onsen, Kaga City → 0761-78-4026 (Yamanaka Onsen Soyu [Kikunoyu]) O 6:45 - 22:00 / Closed : Open All Year Round / ■ 460 JPY [Mapcode: 899 570 214\*22]



#### Yamashiro Onsen [Map:B-6]

This hot spring resort is centered around two communal baths, with a number of ryokans standing around them. Also known as the town of Kutani Ware, the area has mini galleries of Kutani Ware in the ryokans and shops.

♥ 18-128, Yamashiro-onsen, Kaga City J 0761-76-0144 (Yamashiro Onsen Kosoyu) O 6:00 - 22:00 / Closed: Mornings of the 4th Wednesday of the month (opens at noon) / 1 500 ven [Mapcode: 120 133 261\*41]

#### Katayamazu Onsen Machi Cafe [Map:B-6] This hot spring area is located on the shores of the Lake Shibayama, with a view of sacred

Mt. Hakusan. The Machi Café in the Sovu (public bathhouse) serves light meals, coffee, and other beverages. Take in a beautiful view from the inside or terrace seats.

Otsu-65-2, Katayamazu-onsen, Kaga City → 0761-74-0550 (Katayamazu Onsen Soyu) O 11:00 - 17:00 (Last Order 16:00) / Closed : Thursdays [Mapcode: 120 344 078\*77]





#### Kasa no Misaki Cape [Map:A-6]

There is a beautiful contrast between the white lighthouse and the blue sea at this cape. When you stand at the tip of the

cape, you will see a spectacular panoramic view of the Sea of Japan on both sides. You can also enjoy strolling along the seaside trail.

> ₱ Hashitate-machi, Kaga City **J** 0761-72-7892 [Mapcode: 120 336 818\*88]



#### Kibagata Park [Map:B-6]

The development of this park centers on a lake called Kibagata, which provides a fantastic view of Mt. Hakusan. The 6.4-km path through the park is ideal if you wish to take a stroll. You can also hire a boat or a bicycle.

café is open for visitors to enjoy sweets

♥ From 1 Yamanaka Onsen Higashi-machi to Koorogi-machi,

Tourism Association)

[Mapcode: 899 540 691\*14]

Kaga City

while watching mountain streams.

**→** 0761-78-0330 (Yamanaka Onsen

♥ Ra 58, Mitani-machi, Komatsu City

**2** 0761-43-3106

O 8:30 - 17:00 / Closed : Open All Year Round [Mapcode: 120 414 584\*06]



#### **Forest of Wisdom** (Moss Garden) [Map:B-6]

This forest is managed by the local residents who make sustainable efforts to retain its beautiful nature, including the moss gardens and old folk houses.

♥ Tora-71, Hiyo-machi, Komatsu City

**J** 090-7083-6969

 9:00 - 16:00 / Closed : December to March / ■ 500 JPY [Mapcode: 120 266 071\*44]





24





#### Kutaniyaki Art Museum [Map:A-6]

This museum houses and exhibits masterpieces of Kutani Ware, which has a history of 360 years. There are divergent exhibition spaces that contain a display of Kutani Ware, whose patterns vary with the times.

- ♥ 1-10-13 Daishoji Jikata-machi, Kaga City **J** 0761-72-7466
- 9:00-17:00 (last admittance 16:30) / Closed: Mondays(opens on holidays), 12/29 - 1/3 / 3 560 JPY [Mapcode: 120 157 857\*33]

ly designated historic site. It has been handed down since the late Edo period while being repaired and rebuilt until 1940. Next to it is an exhibition building, a mid-Edo house, relocated

Visit the remains of the climbing kiln, a national-

Kutaniyaki Kiln Museum [Map:B-6]

here in 1897. See special exhibitions and try your hand at painting or the potter's kick-wheel in the cultural property designated by Kaga City.

- ♥ 19-101-9, Yamashiro Onsen, Kaga City **9** 0761-77-0020
- **O** 9:00-17:00 (last admittance 16:30) / Closed : Tuesdays (open on holidays) / 350 JPY [Mapcode: 120 134 790\*88]





#### Yunokuni no Mori (Traditional Handicrafts Village) [Map:B-6]

With the old folk houses relocated to a vast forest, this facility offers information on traditional crafts. See the process of making crafts and experience a variety of traditional crafts, such as Yuzen dyeing and ceramics.

- ♥ NA-3-3 Awazu Onsen, Komatsu City **2** 0761-65-3456
- **O** 9:00 -16:30 / Closed : Thursdays / **■** 550 JPY

[Mapcode: 120 262 469\*44]

Motorcar Museum of Japan [Map:B-6] Five hundred prestigious cars from different countries are on permanent display in a vast space. The only existing Rolls-Royce Silver Wraith produced in Britain in 1948, an extraordinary Toyota 2000 GT, and successive Skylines are all must-sees.

**♀** 40 lkkanyama, Futatsunashi-machi, Komatsu City **•** 0761-43-4343

9:00 - 17:00 (last admittance 16:30) / Closed: Wednesdays (Open every day in Aug.) 12/26 - 12/31 / **1** 1,200 JPY [Mapcode: 120 292 660\*82]



**Facilities** 

Hashitate District [Map:A-6]

**♥** Hashitate, Kaga City

[Mapcode: 120 337 647\*25]

The Sea of Japan was a key shipping route

during the Edo period. Rice and other

goods were shipped from Hokkaido to various places along the coast. Hashitate,

which benefitted from maritime trade, has

retained the shipowners' mansions and has

been designated an Important Preservation

District for Groups of Traditional Buildings.

→ 0761-72-6678 (Kaga City Tourism imformation Center)

# Go on a trip to discover present-day Kaga, as well as its history

There are four historic hot spring towns in Kaga. With a rental car, you will be able to visit art museums and visitor experience facilities in the vicinity of each hot spring town. In contrast, there are modern shopping facilities in the suburbs packed with shoppers.





of the kabuki plays. The bronze statues of the three characters stand together here. There is a nearby restaurant and souvenir shop where you can enjoy a fabulous view of the Sea of Japan.

◆ Ataka-machi, Komatsu City → 0761-21-6734 [Kanjincho Monogatari-kan Museum] 9:00 - 17:00 / Closed : Wednesdays; End and Beginning of Year / 300 JPY [Mapcode: 120 590 821\*11]



#### Shopping



Aeon Mall Shinkomatsu [Map:B-6] This is a large shopping center that opened in March 2017 and has around 160 specialty stores.

- 9 315 Seiroku-machi, Komatsu City **2** 0761-20-8530 O 10:00 - 21:00 (depending on the facility) / Closed: Open All
- Year Around [Mapcode: 120 536 041\*77]



Michino-eki Komatsu Kibagata [Map:B-6] The sales floor provides locally produced agricultural products and processed food. You can also collect information on the neighborhood's tourist attractions.

♥ Ke 2-2, Rendaiji-machi, Komatsu City **9** 0761-25-1188 O 8:30 - 18:30 (Apr. - Oct.), 8:30 -

18:00 (Nov. - Mar.) / Closed: 1/1 - 3, Wednesday from Jan to Feb ₹Free Wi-Fi [Mapcode: 120 415 895]



Yamanaka Urushi-za [Map:B-6] This facility displays traditional crafts, including masterpieces that tell the history of Yamanaka lacquerware and modern artisans. It also sells a range of Yamanaka lacquerware, such as daily tableware. accessories, and tea utensils at local prices.

 I-268-2 Tsukatanimachi. Yamanaka Onsen, Kaga City **2** 0761-78-0305 9:00 - 17:30 / Closed: 12/30 -

1/3 / E Free Entry Fee [Mapcode: 120 014 358\*06]



#### Natadera Temple [Map:B-6]

Many of the buildings at this old temple with a 1,300-year history are designated as National Important Cultural Properties. The natural rocky mountains form a unique landscape in the vast precincts, especially with the magnificent autumn leaves. The best time for autumn leaves is from late October to late November.

- ♥ YU-122 Natamachi, Komatsu City
- **2** 0761-65-2111
- 9:15 16:00 / Closed: Open All Year Round / ■ 600 JPY

[Mapcode: 120 230 204\*47]





### A wide variety of leisure activities and experiences

If you wish to experience Japanese traditional crafts, we recommend Yamanaka Lacauerware or Kutani Ware, which both originate from Kaga, There is also a number of other leisure activities and visitor experiences for families, such as fruits picking, hot springs, and walks.



#### Yamanaka Lacquerware – **Wood Carving Experience**

"mokume" is a workshop-cum-store run by a wood base craftsman of Yamanaka Lacquerware. While wood base craftsmen generally cut a shape out of wood, Yamanaka Lacquerware wood base craftsmen apply the best "woodturning" technique in Japan to cut out a round object, such as a bowl, using a potter's wheel.

At the workshop, you can make a wooden vessel through this woodturning technique. A craftsman will then finish your vessel with lacquer or oil at a later date before shipment. Or experience for yourself crafting a small box or an object, which will be shipped at a later date.

[mokume] [Map:B-6]

- ♥ Ni 60, Yamanaka Onsen Sakae-machi, Kaga City **J** 0761-78-1757
- O 10:00 16:00 / Closed : Thursdays / 4,400 JPY ~ [Mapcode: 899 570 063\*33]



#### Kutani Ware - Potter's Wheel and Painting Experiences

Kutani Mangetsu is the largest Kutani Ware specialty shop in Hokuriku. It sells a variety of Kutani Ware, ranging from vessels for daily use to art objects, and also offers a hands-on experience of Kutani Ware.

During the painting experience, you can decorate a vessel, such as a mug, vase, or plate, with the pattern of your choice, while during the potter's wheel experience, you can mold a vessel using an electric potter's wheel. Your item will be shipped at a later date, so you can look forward to receiving your finished item at home. This will become the best memory of your trip.

[Kutani Mangetsu] [Map:B-6]

- Ru 95-2, Nakadai-machi, Kaga City
- **J** 0120-47-2121

O 8:00 - 17:00 (Last Admittance 16:30) / Closed: Open All Year Around / **3** 2,300 JPY ~ [Mapcode: 120 192 288\*60]



### There are many

He, loves history, arts and music, is familiar with the Kaga interesting places area and works as a writer and a tourist guide for several

languages, includes English, French and Italian etc. He provides overseas tourists with a variety of information, including a walking map of hot spring towns as well as accommodation and tourist facilities.

Alexandre Leroi Cortot | From France and living in Yamashiro Onsen, Kaga City



#### Fruits Picking

Kaga Fruit Land is a tourist farm which offers fruits-picking activities all year round, including strawberries from winter to spring; cherries and blueberries in the early summer; grapes from summer to fall; and apples in winter. You can pick seasonal fruits with your own hands and taste them on site. The juice, iams, sweets etc. that are made with the farm's fruits are for sale.

You can spend the whole day at the farm's large grounds as there is also a park golf course and barbecue area.

[Kaga Fruit Land] [Map:A-6]

- I-59-1 Yutaka-machi, Kaga City

**○** 9:00 - 17:00 / Closed: 12/28 - 1/2 / **■** Fruit-picking activities start at 1,650 JPY~

[Mapcode: 120 247 721\*17]



#### **Kaga Coast Nature Trail**

With a view of the Sea of Japan, this 4-km nature trail goes uphill and downhill with gentle curves. It starts at the Cape of Kasa. where a white lighthouse is located, and ends at Katano Beach. The cliffs eroded by the rough waves of the Sea of Japan, unusual rock formations, and caves create magnificent scenery. In contrast, it looks as if the sea blends with the sky when you stroll along a quiet sandy beach, and there are hills with plants and flowers to enjoy. If you walk down the trail while listening to the waves, you will feel as if you are part of nature. In the summer, you can enjoy swimming at Kurosaki Beach or Katano Beach along the way.

[Kaga Coast Nature Trail] [Map:A-6]

- ♥ From Kasa-no-misaki to Katano Kaigan, Kaga City
- **J** 0761-72-7892

[Mapcode: 120 336 818\*88]



#### **Hot Springs**

In the Kaga area, there are four hot spring towns within a radius of roughly 8 km: Awazu, surrounded by foothills; Katayamazu, which sits on the side of Lake Shibayama; Yamashiro, situated on a hillock overlooking the countryside; and Yamanaka, located in the valley between the mountains.

You can drop by and use a communal bath called a soyu in each hot spring town. Why not visit the soyu in all four towns to discover their differences in terms of location and the quality of the springs?

[Yamanaka Onsen] [Map:B-6] [Mapcode: 899 570 214\*22] [Yamashiro Onsen] [Map:B-6] [Mapcode: 120 133 261\*41] [Katayamazu Onsen] [Map:B-6] [Mapcode: 1120 344 078\*77] [Awazu Onsen] [Map:B-6]

[Mancode: 120 293 387\*17]



#### Tsukiusagi no Sato

In the Daishoji domain (now Kaga City), local legend states that a rabbit helped by a man saved the village from flood damage, so rabbits are believed to bring good luck. More than 50 rabbits run around the Rabbit Square, where you can feed and cuddle them. (\*A limited number of visitors can cuddle rabbits during specific time slots.) The on-site store sells over 2,000 items for rabbit lovers as well as rabbit-shaped bakery sweets. The café and restaurant offer a wide variety of dishes. At the sweets factory, visitors can participate in cooking or experience other hands-on programs on weekends (reservation required).

[Tsukiusagi no Sato] [Map:A-6]

- **J** 0761-73-8116

O 9:00 - 16:00 / Closed : Open All Year Around / ■ Free Entry Fee

[Mapcode: 120 123 883\*25]







# Drive on National Route 364 and visit popular sightseeing spots in Fukui

ational Route 364 connects Yamanaka Onsen in the Kaga area to both Eiheiji-cho and Ohno City in Fukui Prefecture. The former contains Eiheiji, the headquarters of the Soto Zen school, while the latter is home to the Fukui Prefectural Dinosaur Museum. This means you have easy access to these places. If you continue driving owards the Sea of Japan, you will find more varied scenery.



#### 1 Tojinbo Cliffs

Designated a Natural Monument of the country, Tojinbo is famous for the view where the raging waves of the Sea of Japan erode the cliffs. The dynamic columns of rock, which span around a kilometer, are a rare geological phenomenon. A trip on an excursion boat allows you to appreciate the beauty of the natural formations in each season.

Anto, Mikuni-cho, Sakai City, Fukui **J** 0776-82-1555 [Mapcode: 264 240 132\*88]



#### 2 Awara Onsen

Since opening in 1883, this historic hot spring town has been loved by many writers and artists. Even now, over a million people come here every year to enjoy taking a bath. The tranquil countryside contains a number of inns that stand in an orderly manner. Each one has its own original way of healing tired travellers, providing fresh seafood from the Sea of Japan and attentive service.

Onsen, Awara City, Fukui **2** 0776-78-6767 [Mapcode: 264 240 132\*88]



#### **3** Echizen Coast Drive

Listed as a quasi-national park, Echizen Coast is characterized by unusual rock cliffs shaped by the erosive power of the wind and waves. The popular driving route features the Cape of Echizen and Tojinbo, both of which are included in the "100 Best Sunsets in Japan." Fresh seafood can be enjoyed throughout the year in the area surrounding the coast, including the famous snow crab in winter.

[Echizen-misaki Cape] [Mapcode: 560 220 469\*77] ◆ Chigadaira, Echizen-cho, Nyu-gun County, Fukui

**J** 0778-37-1234



#### 4 Urushi-no-sato/Urushi-no-sato Kaikan

The entire town of Kawada, Sabae City, Fukui Prefecture is called "Urushi no Sato" (the home of lacquer) and is known for the production of traditional Echizen lacquerware. Located in the town center, Urushi-no-sato Kaikan introduces the history and production process of lacquerware as well as selling it. You can also experience lacquerware painting.

♥ 40-1-2 Nishibukuro-cho, Sabae City, Fukui **2** 0778-65-2727 [Mapcode: 63 138 006\*41]



Around Kaga Onsen - FUKUI

#### The Fukui Prefectural Dinosaur Museum

Katsuyama City, Fukui Prefecture is known across the country as a gold mine for dinosaur fossils. It is home to one of the world's largest dinosaur-themed museums. The spacious exhibition spaces contain a display of impressive dinosaur skeletons, fossils and specimens, dioramas, and reconstructed models. Both children and adults can have a great time.

♥ 51-11 Terao, Muroko-cho, Katsuyama City, Fukui **2** 0779-88-0001 [Mapcode: 240 886 544\*85]



#### 6 Eiheiji Temple

Zen master Dögen opened this Zen training monastery in 1244. Every year, 500,000 worshippers visit the tourist spot that represents Fukui Prefecture. Over 70 buildings stand in an orderly manner in the vast precincts of the temple, surrounded by cedar trees. In 2015, it was awarded two stars in the "Michelin Green Guide Japon."

9 5-15 Shihi, Eiheiji-cho, Yoshida County, Fukui **2** 0776-63-3102 [Mapcode: 63 507 299\*71]





# Drive through magnificent nature and feel the refreshing wind

Your heart will beat fast when you drive from the plains to the foot of the mountains and see the mountains approaching. Streams from Mt. Hakusan feed into the Tedori River, which then flows into the Sea of Japan. The water in the upper reaches of the river looks powerful due to the steep terrain.



#### Tedori Gorge [Map:B-6]

The torrent of the Tedori River has created a beautiful gorge, with its 20-30-meter-high cliff stretching for around 8 kilometers. In particular, sheets of spray from the powerful "Watagataki Falls" pour down to the gorge from the 32-meter-high cliff, as if cotton is dancing.

- **♥** Hakusan City
- → 076-255-5310 (Hakusan City Tourism information Center) [Mapcode: 507 616 497\*71]



#### Tsurugi's townscape [Map:B-6]

The post station town of Tsurugi prospered around its many historical shrines and temples. It is home to long-established sake, miso, soy sauce, vinegar breweries and a rice malt store. Yokomachi Urarakan, the merchant house built around 190 years ago, now provides a rest area.

#### [Yokomachi Urarakan]

- ♥ TA 1 Tsurugi-shinmachi, Hakusan City
- **J** 076-272-0001, 076-273-5699
- O 10:00 16:00 / Closed : Open all year round (Obon holiday and the year-end and New Year holidays) / 
  Free Entry Fee [Mapcode: 41 105 204\*03]



#### Torigoe Castle Ruins [Map:B-6]

These are the remains of a medieval castle that was built at the mountain summit at an altitude of 312 meters. A gate and stone walls, etc. have now been restored.

- ♥ Misaka-machi, Hakusan City
- → 076-274-9579 (Hakusan City Government office) [Mapcode: 507 702 524\*30]



#### Shishiku Highland [Map:C-6]

This plateau surrounded by rich greenery has a gondola that will take you to the summit 650 meters above sea level, from where there is a grandstand view of the Kanazawa plain and the Sea of Japan. At the summit, it's also possible to experience a two-person paraglider with an instructor.

- ♥ RI-110 Yahata-machi, Hakusan City → 076-273-8449 (Park Shishiku)
- [Mapcode: 41 077 338\*71]



#### Hakusan Shirakawa-go White Road (Toll Road) [Map:C-6]

This 33.3-km toll road passes through Mt. Hakusan's majestic nature and connects Hakusan Ichirino Onsen and the World Heritage Shirakawa-go. Red leaves color the roadside in autumn and the sea of clouds may be seen in the morning on sunny days.

- **♥** Chugu, Hakusan City
- **→** 076-256-7341 (Hakusan Forest Road Office) / Closed in Winter [Mancode: 549 008 181\*58]


#### Fukube Falls [Map:C-6]

Wonders

Located halfway along the Hakusan Shirakawa-go White Road, this 86-meter-high waterfall is the best spot on the road. The waterfall basin is very close to the car park, enabling you to see the water flowing down the cliff and crashing onto the exposed rock below.

[Mapcode: 950 878 562\*25]





Shirayama Hime Jinja Shrine [Map:C-6] This is the head of the 3,000 Shiravama shrines across Japan that are dedicated to Mt. Hakusan. The vast precincts contain huge old trees standing in line, with a solemn atmosphere in keeping with sanctuary.

- ♥ 105 Sannomiya-machi, Hakusan City **9** 0761-92-0680
- 9:00 16:00 (April October), 9:30 15:30 (November) / Closed: December - March Treasure Hall: 300 JPY [Mapcode: 41 046 741\*85]



Ishikawa Insect Museum [Map:B-6]

Many insects from all over the world are on display. In the butterfly greenhouse, the largest on the Sea of Japan side, you can see butterflies flying all year round.

- ♥ Inu-3, Yahata-machi, Hakusan City **2** 076-272-3417
  - 9:30 17:00 (April to October) 9:30 -16:30 (November to March) / Closed: Tuesdays, 12/29 - 1/1 / **3** 410 JPY [Mapcode: 41 076 816\*36]

Kutani Ceramic Art village [Map:B-6]

This facility offers information on Kutani Ware. Ishikawa's representative traditional craft. The "Nomi Kutani Ceramics Museum" on the premises offers hands-on classes, such as a potter's wheel and overglaze painting.

- 9 22. Izumi-dai-minami, Nomi City
- **J** 0761-58-6102
- 9:00 17:00 / Closed : Open All Year Round Free Entry Fee

[Mapcode: 41 032 022\*60]





Shiramine Traditional Building District [Map:B-7]

The houses in this settlement were built during the Edo and Meiji periods. In Shiramine, which is one of the heaviest snowfall areas in Japan, the houses and streetscape capture the wisdom of people who live with the snow. It will make you feel nostalgic.

- **♀** Shiramine, Hakusan City **2** 076-259-2721
- [Mapcode: 120 293 387\*17]

#### HAKUSAN Tourist **Facilities**

#### Ishikawa Zoo [Map:B-6]

This zoo has created an environment that is similar to the original habitat of the animals through the arrangement of plants, rocks, ponds, etc. while making the best use of the natural topography. It showcases around 3,600 animals of 200 different species.

- 9 600 Tokusan-machi, Nomi City **J** 0761-51-8500
- 9:00 17:00 (last admittance 16:30) / Closed: Tuesdays (Wednesday when Tuesday is a public holiday); 12/29 - 1/1 / 3 840 JPY [Mapcode: 41 035 625\*88]



#### Tedori Fish Land [Map:B-5]

Featuring a number of kid-friendly rides, this amusement park is popular with families. There are also game arcades and Ultraman stage shows, so you can have a great time, even when it rains.

- ♥ Tu 58, Ao-machi, Nomi City
- **J** 0761-57-2211

O 10:00 – 17:00 (Opening hours and closing days vary according to the season.) Closed: Wednesdays (Mar.-Nov.), Weekdays (Dec.-Feb) 
Free Entry Fee [Mapcode: 41 121 643\*47]





#### Aeon Mall Hakusan [Map:B-5]

This large shopping mall opened in July 2021. There are roughly 200 specialty shops and 40 dining options, from fancy restaurants and a food hall to cafés.

- ♥ Yokoe-machi, Hakusan City **J** 076-216-1350
- O 10:00 21:00 (Varies by store) / Closed : Open All Year Round 🕏 Free Wi-Fi [Mapcode: 41 430 875\*02]

#### Michino-eki

Equipped with rest facilities, these serve as an oasis for drivers, in addition to providing sightseeing information and selling local specialties.

Plenty of spots to enjoy with your family



#### Michino-eki Megumi Hakusan [Map:B-5] A new Michino-eki (roadside

station) which opened in April

- ♥ 2183, Mivamaru-machi, Hakusan Citv **J** 076-276-8931
- 9:00 19:00 (April to October), 9:00 - 18:00 (November to March) ₹Free Wi-Fi

[Mapcode: 41 257 748\*77]



#### Michino-eki

Shirayama-San [Map:C-6] The observation room on the second floor overlooks the flow of the Tedori River.

- 9 200, Wasadani-machi, Nomi City **2** 076-273-4851
- ♠ https://www.michi-no-eki.ip/ stations/viewe/470

O 9:00 - 17:30 ₹ Free Wi-Fi [Mancode: 41 076 000]



Michino-eki Sena [Map:C-6] This is located conveniently close to the entrance of the Hakusan Shirakawa-go White Road.

- 9 163-1 Tora, Seto, Hakusan City **)** 076-256-7172
- 9:00 17:30 (Apr.-Nov.), 9:00 -17:00 (Dec.-Mar.) / Closed: Wednesdays (\*The end of Nov. - Mar) [Mapcode: 507 438 158]

38



# Get out of the car and interact with nature and culture

The Hakusan area offers visitor experience and hands-on experience programs that are based on the area's rich nature and culture. As well as an exhilarating drive into the mountains, you can get out of the car and interact with nature by enjoying the outdoor leisure activities.



#### Skiing

Hakusan Ichirino Onsen Ski Resort is the largest ski resort in Ishikawa. A large gentle slope outside the center house is suitable for beginners and families. Skiers and snowboarders of all levels enjoy the resort. The Nodaira piste remains in good condition throughout the season, and three tough slopes with non-compacted snow are ideal for advanced skiers and snowboarders.

[Hakusan Ichirino Onsen Ski Resort] [Map:C-6]

- RI 63 Ozoe, Hakusan City
- **J** 076-256-7412

Season: Dec - Feb. / ◎ 8:30 - 16:50(Weekday), 8:00 - 16:50(Saturday, Sunday, Holidays) / ⑤ 4,200 JPY(1Day Ticket) [Mapcode: 507 356 724\*46]



#### Cycling

The Tedori Gorge Road is a cycling road, which runs around 20 km each way from Juhachigawara Park, located on the right bank of the Tedori River, to Michi-no-Eki Sena. Enjoy a leisurely bicycle trip on a gently undulating hill with a view of Mt. Hakusan, which looks different when you cycle. Also, don't miss out the Tedori Gorge and the Watagataki Falls. Hakusan City Tourism League and Michino-eki Shirayamasan rent out both normal bicycles and electric ones.

[Tedori Gorge Road / Cycle hire] [Map:C-6]

- ♥ 200 Wasadani-machi, Nomi City
- **J** 076-273-4851

[Mapcode: 41 076 000]



### A rich and vibrant natural environment and culture

She works at Hakusan Tedorigawa Geopark Promotion Council. She

says, there are many lovely people throughout Hakusan City that are enthusiastic about nature and traditional culture. Whenever her friends visit, the first place she always goes is into the mountains. Whether she shows them beautiful hiking trails, fishing spots with crystal clear water, or the traditional mountain villages, the Hakusan foothills is where the action is.

**Susan May** From Australia and living in Hakusan city



#### Kutani Ware Experience

Nomi Kutani Ceramics Museum exhibits Kutani Ware, one of the traditional crafts that represent Ishikawa, and runs a number of Kutani Ware workshops.

During the painting experience, staff will provide you with a white porcelain vessel, which you decorate with your original design using traditional paints. During the ceramics making experience, you can create a vessel in the shape of your choice, either by hand or using a potter's wheel. In addition to appreciating Kutani Ware, you will have fun creating it with your own hands.

[Nomi Kutani Ceramics Museum] [Map:B-6]

- **9** 0761-58-6300

© 9:00 - 17:00 (last admittance 16:30) / Closed : Mondays (Tuesdays when Monday is a public holiday); 12/29 - 1/3 / ■ 2,000 JPY [Mapcode: 41 032 015\*74]



#### Trekking / Hiking

There are a number of hiking courses at Mt. Hakusan, which remains untouched, including the fields covered by alpine flowers and primeval beech forests. If you wish to enjoy casual trekking in nature rather than full-scale mountaineering, we recommend trekking in the vicinity of Ichinose Visitor Center in Shiramine, the gateway to the Mt. Hakusan trail. It takes around 50 minutes to make a round trip from the Visitor Center to the Hakusan Observatory, where you can enjoy a great view.

[Ichinose Visitor Center] [Map:C-7]

- No-35-1, Shiramine, Hakusan City
- **J** 076-259-2504

Season: 5/1 - 11/5 / **②** 8:45 - 17:00 / **⑤** Free Entry Fee [Mapcode: 791 714 342\*71]



#### **Hot Springs**

The Hakusan area is blessed with a gift from the holy Mt. Hakusan and it is dotted with unique hot springs. Ichirino Onsen, located at the entrance of the Hakusan Shirakawa-go White Road, is characterized by its transparent, colorless spring water, which has a slight scent of sulfur. You can stay in the accommodation, which is proud of these hot springs, or just drop by the hot spring center, Tenryou, without spending the night. Shiramine Onsen is surrounded by the mountains and has a public hot spring bath, Shiramine Onsen Soyu, The spring water has a reputation for making the skin as smooth as silk after a bath.

[Hakusan Iyashinoyu Tenryo] [Map:C-6] [Mapcode: 507 356 525\*11]

[Shiramine Onsen Soyu] [Map:B-7] [Mapcode: 507 015 496\*36]



#### Soba-Making Experience

Torigoe in the Hakusan area is known for its production of *soba* (buckwheat). It does this by taking advantage of the cool climate of the mountainous area. In the fall, the fields are covered in white buckwheat blossoms.

Niwaka Kobo is a community-based facility that sells locally harvested fresh agricultural products, as well as the processed food that is made with them. It also offers a soba-making experience, where you make soba under a local master's guidance and eat it on site. Your soba will taste exceptional because you made it yourself.

[Niwaka Kobo] [Map:B-6]

- ♥ To 3-7, Mitsuya-no-machi, Hakusan City
- **2** 076-255-5930

③ 10:00 - 17:00 / Closed : Irregular / ■ 2,000 JPY ~ [Mapcode: 507 557 390\*03]





Tastes that have been nurtured and

**Edible Wild Plants** 

A wide variety of edible wild plants grow naturally

in the mountainous area of Hakusan. You can boil, stir-fry, or deep-fry them to enjoy their bitter taste, which makes you feel the arrival of spring.

#### Gibeir (Game) Cuisine

In the Hakusan area, fine gibei (game) meat is distributed thanks to the slaughterhouse that is authorized both in terms of hygiene and technology. Local restaurants and accommodations offer healthy and tasty gibeir cuisine.

loved by people living in the moun tains

In spring, the snow that piles up on the holy Mt. Hakusan turns into water and feeds into the Tedori River. It also soaks deep underground into the forest, the bottom of the river, and rice fields, and becomes a clean subsoil water for the people. The Hakusan area offers rice and vegetables that have been grown with clear water as well as tasty ingredients, such as edible wild plants, mushrooms, and river fish. Its rustic food culture is unique to a mountain village and conveys a new feeling. This food experience will make you feel purified from the inside of your body as you bite into it. Only the people who have visited this place will have the chance to appreciate the excitement of

this trip.



#### Hakusan Hyakuzen

These dishes are prepared with an abundant use of wild vegetables. The feast used to be served at home during a Buddhist memorial service to express one's gratitude to nature and family members.



Horse chestnuts used to be an important

staple food in the Shiramine area due to the limited number of rice fields. Tochimochi is a

remnant of that food culture. It is made by

Tochimochi

#### Katadofu

Tofu is generally soft, but this is a hard tofu that has been firmly compressed. People living at the foot of Mt. Hakusan have been consuming it since the olden days. Eat a slice of it and enjoy its rich taste.



#### Soba

The Hakusan area, where soba (buckwheat) is grown, is nicknamed "Soba Way" because of the large number of restaurants that serve homemade soba.





# Drive along the Ha kusan Shirakawa-go White Road

The Hakusan Shirakawa-go White Road connects Hakusan City, Ishikawa Prefecture with Shirakawa-go, Gifu Prefecture. The driving route is a tourist attraction in itself, with a fantastic view of Mt. Hakusan. Attractive sightseeing spots await in both Gifu and Nagano Prefectures, at the end of the 33.3-km drive.

# AROUND HAKUSAN GIFU / NAGANO

Hakusan Shirakawa-go



#### Shirakawa-go World Heritage Site

There are more than 100 small and large gassho-style houses in Shirakawa-go. While the landscape is regarded as the "home of Japan," people continue to live normally there. Take a look inside the gassho-style houses to learn about their lifestyle that dates back to the olden days, as well as their wisdom of life.

**9** Ogi-machi, Shirakawa Village, Gifu **→** 05769-6-1013 [Mapcode: 549 019 514\*41]



Gifu Prefecture



#### 6 Kamikochi

Kamikochi is the crown jewel of the Japanese Alps. The scenic area is a basin at 1500 meters elevation. The Alps rise an additional 1500 meters from there, creating a stunningly magnificent background with the beautiful aquamarine Azusa River in the foreground. One of the best ways to enjoy Kamikochi is to spend the night and take an uncrowded evening or early morning stroll.



#### 2 Takayama Historical District

Takayama is where the "historical district" that flourished from the 17th century as a town of samurai and merchants remains. You can walk around the area and eat, see, experience all that this charming town has to offer, from the morning market packed with fresh produce from Hida, to the rickshaw pullers going around town, to the myriad of temples and more.

**♥** Kamiichino-machi, Takayama City, Gifu **→** 0577-32-3333 [Mapcode: 191 196 585\*52]



#### 3 Hida Furukawa and Satoyama Cycling

Hida Furukawa is a townscape brimming with a quaint atmosphere, its white-walled storehouses a backdrop to the Seto River where about a thousand Japanese carp swim. A beautiful farm village settlement extends at its surroundings where you can leisurely travel around by bike as part of a cycling tour and come into close contact to a variety of things like the local culture and people living the Satoyama way of life.

♥ Nino-machi, Furukawa-cho, Hida City, Gifu → 0577-73-5715 [Mapcode: 191 547 010\*03]



#### Okuhida Hot Spring Villages

With the 3,000-meter-high Japan Northern Alps in the background, Okuhida Hot Spring Villages is a vast hot spring resort comprising the five towns of Hirayu, Shinhirayu, Fukuji, Tochio, and Shinhotaka. You can bathe in a secret hot spring or relax in an open-air bath at a Japanese inn. The resort also has easy access to the Shinhotaka Ropeway.

♥ Okuhida Onsen-go, Takayama City, Gifu ✔ 0578-89-2614 [Mapcode: 620 887 153\*28]



#### Shinhotaka Ropeway

This is the only place in Japan with a two-story gondola. It will take you to the world above the clouds, at an altitude of 2,156 meters. The observation deck has a magnificent 360-degree panoramic view of the Japan Northern Alps. You can also appreciate the beauty of the four seasons in Japan, including seasonal flowers from April to September and autumn leaves in October.

♥ Shinhotaka, Okuhida-Onsen-go, Takayama City, Gifu ✔ 0578-89-2252 [Mapcode: 898 114 822\*88]



#### The city with samurai spirit and castle town's character

Kanazawa, which flourished as a castle town under the Kaga domain, still retains the historic townscape and landscape that was designed during the feudal period. (1583-1869) A number of sophisticated traditional crafts are still alive in people's everyday lives. Kanazawa's historic heritages are gathered compactly in the city center. The city's new attractions include the 21st Century Museum of Contemporary Art, Kanazawa, and the redeveloped Kanazawa station. With a combination of new and old cultures, Kanazawa has become a popular tourist destination in the country.



#### Kenrokuen Garden

Developed by successive lords of the Kaga domain over a long period of time, the garden features beautiful scenery every season.

9 1 Kenrokumachi, Kanazawa City **J** 076-234-3800 [Mapcode: 41 529 086\*82]



to reside, is now maintained as a park. These buildings have survived since the Edo period.

♥ 1-1 Marunouchi, Kanazawa City **2** 076-234-3800 [Mapcode: 41 529 465\*00]



#### **Chava Districts**

Kanazawa has three hospitable chaya (teahouse) districts, where geigi (geisha) perform dance and music in a teahouse drawing room.

♥ Higashiyama, Kanazawa City [Mapcode: 41 560 309\*17]



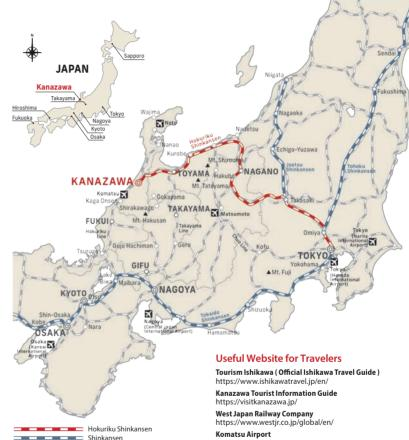
#### Nagamachi Samurai District

Samurais of the Kaga domain used to live in this district, with the atmosphere making you feel as though you've travelled back in time.

♥ Nagamachi, Kanazawa City [Mapcode: 41 528 223\*33]



Japan is a small country, but each region has its own Kanazawa in Brief unique culture. Kanazawa, the biggest city in the Hokuriku region, is located in the middle of Japan's main island. It's easy to get to from both Tokyo and Osaka by road or rail.



#### **Getting to Kanazawa**

<b>J</b>		
	By plane	Tokyo · 1h · Komatsu · 40min · Kanazawa
	By train	Tokyo 2h30 Kanazawa
	By bus	Tokyo 7h30 Kanazawa
	By train	Osaka 2h30 Kanazawa
	By bus	Osaka 1h Kyoto 4h Kanazawa
	By train	Nagoya 2h30 Kanazawa
	By bus	Nagoya 4h Kanazawa

#### Access to Kanazawa by car

- ☐ Tokyo I C ► Kanazawa Nishi I C / 568km(353miles)
- ── Narita International Airport 

  ── Kanazawa Higashi I.C / 552km (343miles)
- A Nagoya I.C ► Kanazawa Higashi I.C / 243km (151miles )
- ── Kyoto Higashi I.C 

  ── Kanazawa Nishi I.C / 246km( 153miles )

http://www.komatsuairport.jp/index\_en.html

Chubu Centrair International Airport, Nagova https://www.centrair.ip/en/

Kansai International Airport https://www.kansai-airport.or.ip/en

Narita International Airport

https://www.narita-airport.jp/en

Haneda Airport

http://www.haneda-airport.jp/en/

JNTO ( Japan National Tourist Organization ) https://www.jnto.go.jp/

Japan Tourism Agency

http://www.mlit.go.jp/kankocho/en/

Central Nippon Expressway Company (NEXCO CENTRAL) http://global.c-nexco.co.jp/en/

Drive Ishikawa

http://www.driveishikawa.info/

- · Police: Counseling Line for Foreigners with questions regarding crime and safety • Tel: 076-225-0555
- Open: Monday to Friday, 9:00-17:00 (excluding 29, Dec. 3, Jan. and national holidays) · Languages: English, Spanish, Russian, Portuguese, Chinese

FOR EMERGENCY

55 46



# 21st Century Museum of Contemporary Art, Kanazawa

Housing a collection of contemporary art, the new top attraction in the art and craft city, Kanazawa, attracts attention from both home and abroad.

♥ 1-2-1 Hirosaka, Kanazawa City **少** 076-220-2800 [Mapcode: 41 499 849\*71]



#### D.T. Suzuki Museum

This facility introduces the thoughts and background of D. T. Suzuki, a world-renowned Buddhist philosopher who was born in Kanazawa and introduced "Zen" to the West. Take a seat in the "Contemplative Space" and watch the "Water Mirror Garden," where you will experience the feeling of deeply facing your inner self.

**9** 3-4-20, Honda-machi, Kanazawa City **→** 076-221-8011 [Mapcode: 41 499 530\*71]



#### **Omicho Market**

Boasting about 180 vendors selling a wide variety of products including fresh seafood and local vegetables, this "Kanazawa's kitchen" has been supporting the gastronomic culture of the city for nearly 300 years.

**9** 50 Kami-Omicho, Kanazawa City **2** 076-231-1462 [Mapcode: 41 559 182\*44]



#### National Crafts Museum

As a national art museum for the promotion of crafts, it exhibits works indispensable to the history of Japanese crafts, including those by holders of Important Intangible Cultural Properties (National Living Treasures) and members of the Japan Art Academy.

**9** 3-2 Dewa-machi, Kanazawa City **2** 050-5541-8600 [Mapcode: 41 499 652\*11]



#### Kaga-Honda Museum

The Kaga-Honda family served as the chief retainer of the Kaga Domain. This is a museum of samurai culture, where visitors can see a collection including the armor and swords. Other items on display include the gorgeous bridal trousseaus belonging to the Maeda family daughters who married into the Honda family.

**♥** 3-1 Dewa-machi, Kanazawa City **೨** 076-261-0500 [Mapcode: 41 499 566\*22]



#### Ishikawa Prefectural Museum of Art

It exhibits valuable cultural assets handed down by the Kaga Domain such as the "Iroe Kijikoro", a pheasantshaped incense burner that is a designated national treasure. In the adjacent Conservation Studio, visitors can observe the restoration work of cultural properties.

47

**9** 2-1 Dewa-machi, Kanazawa City **→** 076-231-7580 [Mapcode: 41 499 771\*82]



#### Ono District

**Around Kanazawa** 

Ono-machi in the northern part of Kanazawa City prospered as a port town during the Edo period. Also known for its soy sauce production, the storehouses dotted around bring a quaint atmosphere to the townscape.

**9** 18-6, 4 Chome-Ko, Ono-machi, Kanazawa City **3** 076-268-1301 (Ono Shoyu Brewery Association) [Mapcode: 41 702 467\*42]



#### 2 Yuwaku Onsen

This small hot spring town is located in a green mountainous area, about 20 minutes by car from Kanazawa City center. The soyu (public bathhouse) allows you to have a dip in a hot spring without having to stay at a ryokan.

**9** I-1, Yuwaku-machi, Kanazawa City **→** 076-235-1380 [Public bath Shirasagi-no-yu] [Mapcode: 549 811 788\*33]



#### Kanazawa Yuwaku Edomura

This open-air museum is located in the hot spring area of Yuwaku Onsen, surrounded by mountains, in the suburbs of Kanazawa. It preserves and exhibits buildings from the Edo period (1603–1868).

**9** 35-1 Yuwaku-araya-machi, Kanazawa City **J** 076-235-1267 [Mapcode: 549 841 423\*17]



#### 4 Kita-ke Residence

**AROUND** 

**KANAZAWA** 

With its historical sites gathered close together, a rental car will increase your

options on your Kanazawa trip. Take

advantage of the location to reach

minutes by car and visit attractive

the sea and mountains in 30

sites in the suburbs.

The Kita family were wealthy farmers who were appointed to manage and supervise farming villages in the Kaga domain. The fascinating main building and the front gate were built at the beginning of the 19th century and are listed as Important Cultural Properties of Japan.

**9** 3-8-11 Honmachi, Nonoichi City **J** 076-248-1160 [Mapcode: 41 404 426\*14]



#### **⑤** Kanazawa Port Cruise Terminal

The cruise terminal can accommodate two cruise ships at the same time. Overlooking the Sea of Japan, it offers an illuminated view from the on-site restaurant and holds concerts and other events during the off-season.

Ri-65 Muryoji-machi, Kanazawa City
 J 076-225-7030
 [Mapcode: 41 674 512\*47]



金沢湯浦江戸村

#### **3** Uchinada Beach

Yuwaku Onsen 2

a Kitaro Museum of Philo 西田機多郎記念哲学館

と里山海道

00

e-machi Chava District

Utatsuyama Park 卵辰山公園 Kanazawa Castle Park 金沢城公園

主計町茶屋街

ホリ牧場 夢ミルク

Hahakoi Kaido Senhi

母恋街道 千本桜

大根布JC

し茶屋街

0 0

喜多家記念館

porary Art, Kanazawa 全訳21世紀美術館

ichinada Beach 内灘海水浴場 6

The Uchinada Beach is about a 30-minute drive from central Kanazawa and is packed with sea bathers in the summer. From early June, people enjoy marine sports on the surrounding coasts. You can also watch a spectacular sunset over the sea.

4-153 Chidoridai, Uchinada-machi, Kahoku City
 076-286-6708
 [Mapcode: 41 795 852\*74]



#### Nishida Kitaro Museum of Philosophy

This museum introduces the philosophy and life of Japan's leading philosopher, Nishida Kitaro. The building was designed by world-famous architect Tadao Ando. Its intricate, maze-like, and complicated space will encourage you to "think."

**9** I-1, Uchihisumi, Kahoku City **J** 076-283-6600 [Mapcode: 336 158 318\*88]

俱利迦羅不動寺



#### Kurikara Fudoji Temple

The temple has enshrined one of Japan's three Fudo Myo-o deities for around 1,300 years. Walk in the precincts of the main hall located on the Kurikara Pass on the border of Ishikawa and Toyama to enjoy the fantastic view and the natural beauty of each season, including double-flowered cherry blossom, azaleas, and autumn leaves.

 ¶ Ri-2 Kurikara, Tsubatamachi, Kahoku District
 → 076-288-1451
 [Mapcode: 122 578 216\*48]



#### 3 Yumemilk-kan (Hori Farm)

Located in the vast grounds of a farm, this shop sells a popular soft-serve ice cream made using plenty of freshly squeezed milk.

♥ 243 Kosei, Uchinada-machi, Kahoku County **೨** 076-255-1369 [Mapcode: 41 891 779\*74]



#### **©** Kahokugata Sunflower Village

n, The 23,000-m<sup>2</sup> site is awash with sunflowers from late July to early August every year.

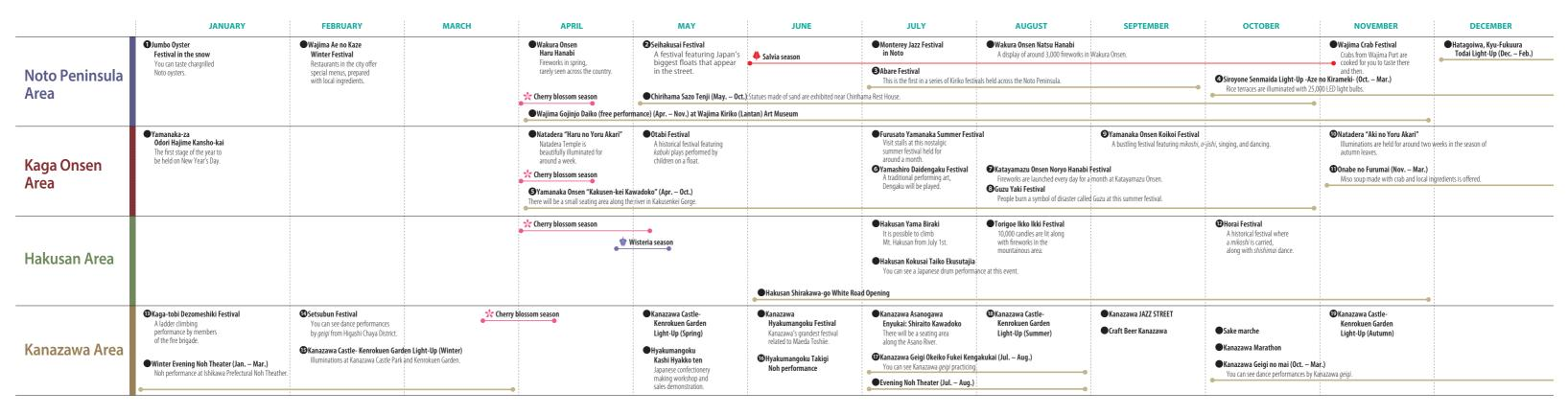
**9** Koto, Tsubatamachi, Kahoku District **→** 076-288-4424 [Mapcode: 336 007 599\*14]



49 • Address / J Contact / O Business Hours / 🗉 Rate 50

# ISHIKAWA FESTIVALS & EVENTS SCHEDULE











Kuratsuki, Kanazawa City, Ishikawa Prefecture, 920-8580 Tel.076-201-8110 https://www.ishikawatravel.jp/en/

#### **Toyama Tourism Organization**

Sogawa, Toyama City, Toyama Prefecture, 930-8501 Tel. 076-441-7722

https://foreign.info-toyama.com/en/

#### **Fukui Prefectural Tourism Federation**

Hoei, Fukui City, Fukui Prefecture, 910-0004 Tel. 0776-23-3677

https://en.fuku-e.com/

**Gifu Prefecture Tourism Federation** Yabuta-minami, Gifu City, Gifu Prefecture, 500-8384 Tel. 058-275-1480

https://visitgifu.com

Nagano Tourism Organization Okada-machi, Nakagosho, Nagano City, Nagano Prefecture, 380-0935 Tel. 026-219-5271

https://www.go-nagano.net/en/









ISHIKAWA TRAVEL



https://www.ishikawatravel.jp

